

November 16, 2023



MARCUS PACHNER
The Pachner Company



BONNIE NIZIOLEK
Norris Design



RYAN LITTLETON
HR Green, Inc.

OVERVIEW


Agenda

- MEETING GUIDELINES
- 2 VICINITY MAP
- 3 UPLANDS UPDATE
- 4 PDP COMMITMENTS
- 5 INFRASTRUCTURE IMPROVEMENTS
- 6 CONSTRUCTION RESOURCES
- 7 Q&A



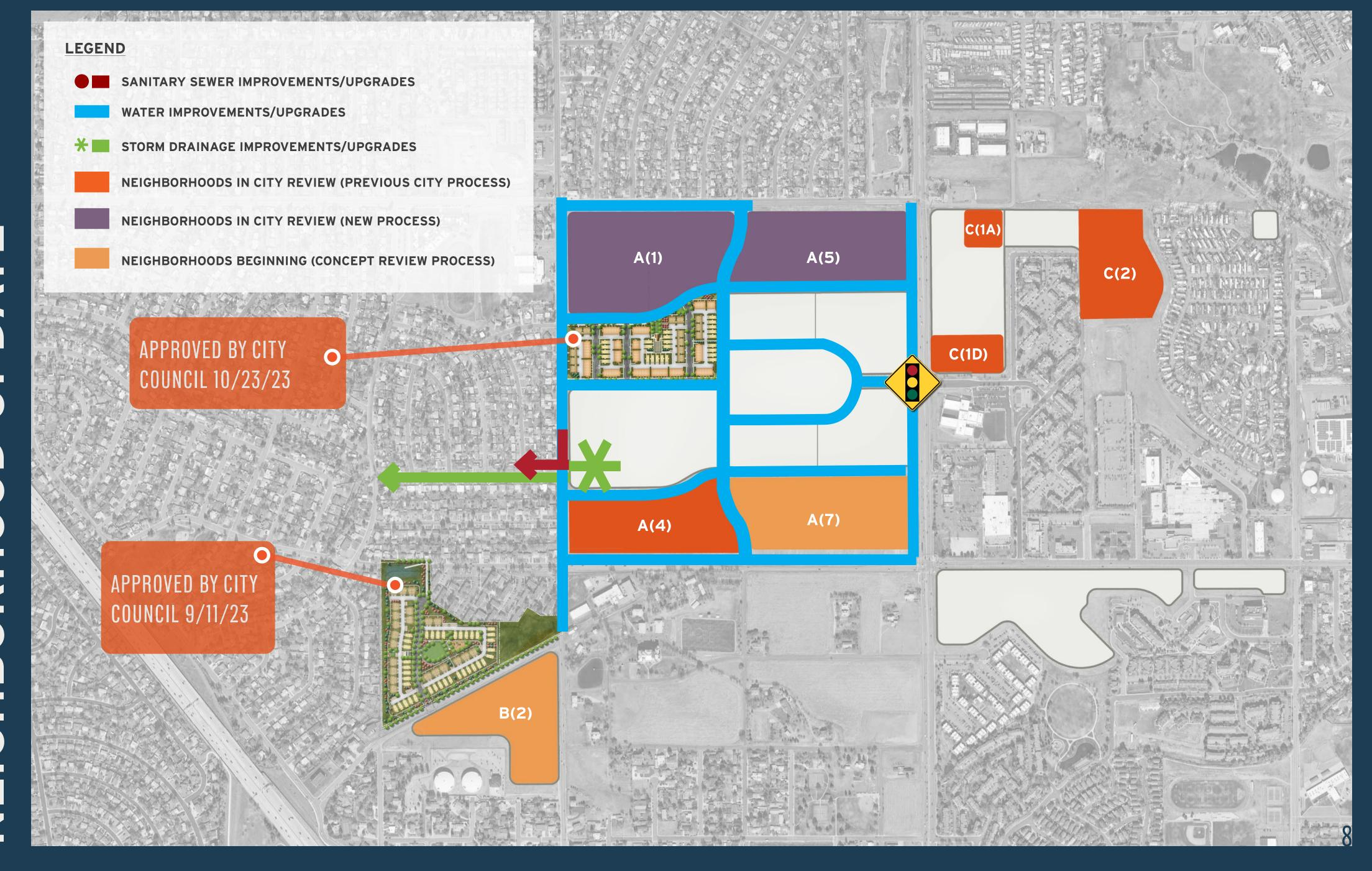
MEETING GUIDELINES FOR SUCCESS

- THANK YOU, CROWN POINTE. Be respectful of staff at Crown Pointe, who are working late to accommodate us, the meeting will end promptly at 6:30. We'll need everyone to exit the school at that point.
- ➤ If individual follow-up is needed, please email us at: info@UplandsColorado.com
- ➤ **Q&A OPPORTUNITY:** There will be ample opportunity for Q&A, however we will only take one question at a time to ensure everyone has a chance to participate.
- We will not entertain a discussion about whether the Uplands community will be moving forward, as we have already received some of our construction permits and have broken ground.
- LET'S KEEP IT RESPECTFUL. We will not tolerate disruptions or disrespectful behavior and those who are not able to participate in a constructive way may be asked to leave.



UPLANDS UPDATE





ED COUNCIL APPROVABBOURHOOD PLAN



BOUNCIL APPROVED BORHOOD PLAN



LAND USE DATA CHART

- » 135 homes
 - → 25 SFD homes
 - → 30 SFA (paired homes)
 - → 80 SFA (townhomes)
- » 9.78 du/ac
- » 35' max building height

SUSTAINABILITY

Approved Uplands Homes

All SFD and SFA homes comply with EnergyStar and WaterSense

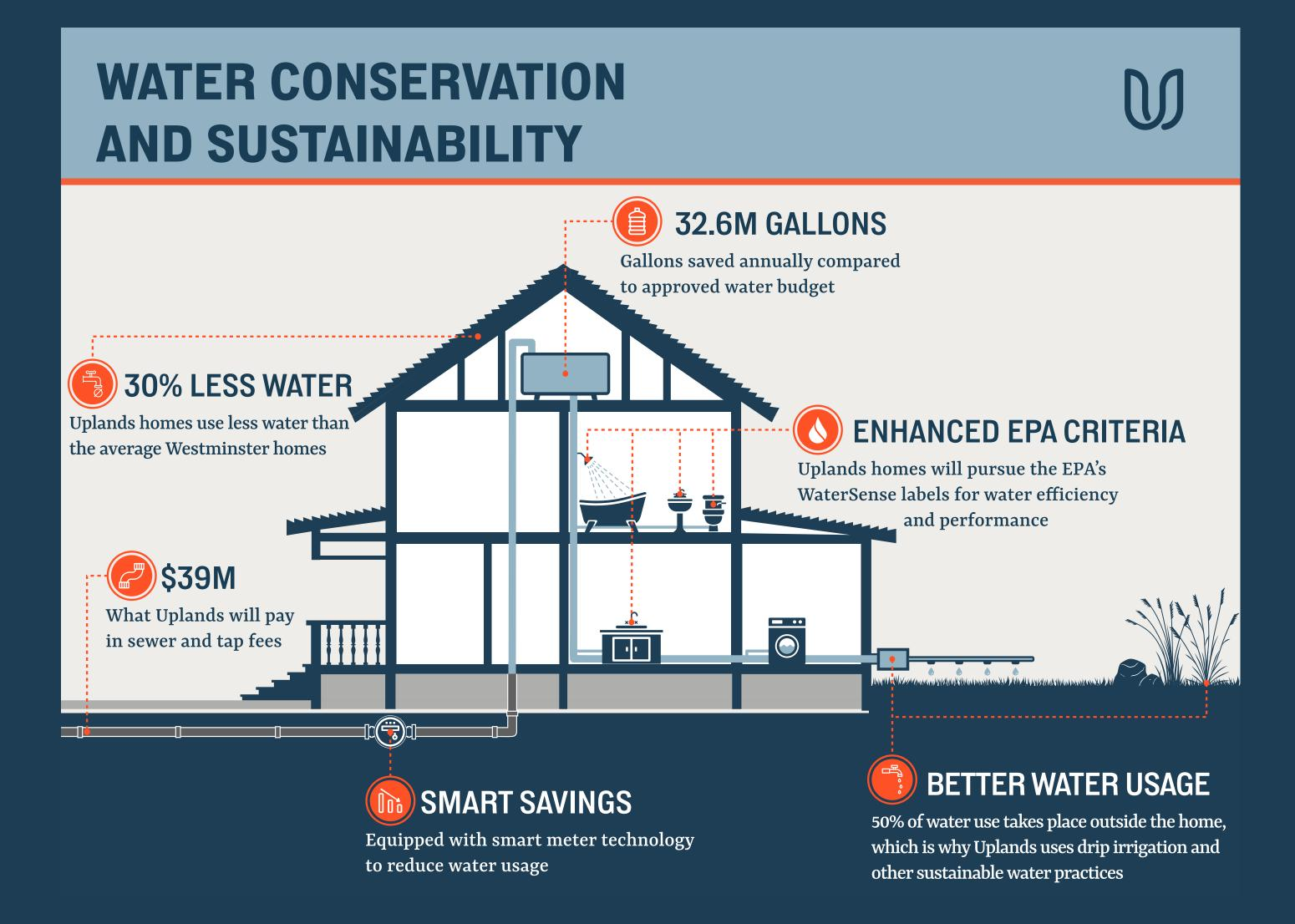
All SFD and SFA homes feature Level 2 EV car charging in the garage

All SFD homes with traditional roofs are designed as 'solar ready'

Proposed landscape plans include high water turf areas covering far less than the 20% coverage allowed in the City's landscape regulations.

All tree lawns consist of low water use shrub material and native seed instead of high-water use turf.

The landscape design is focused on creating pollinator corridors throughout the site by way of species selection and linked green spaces.



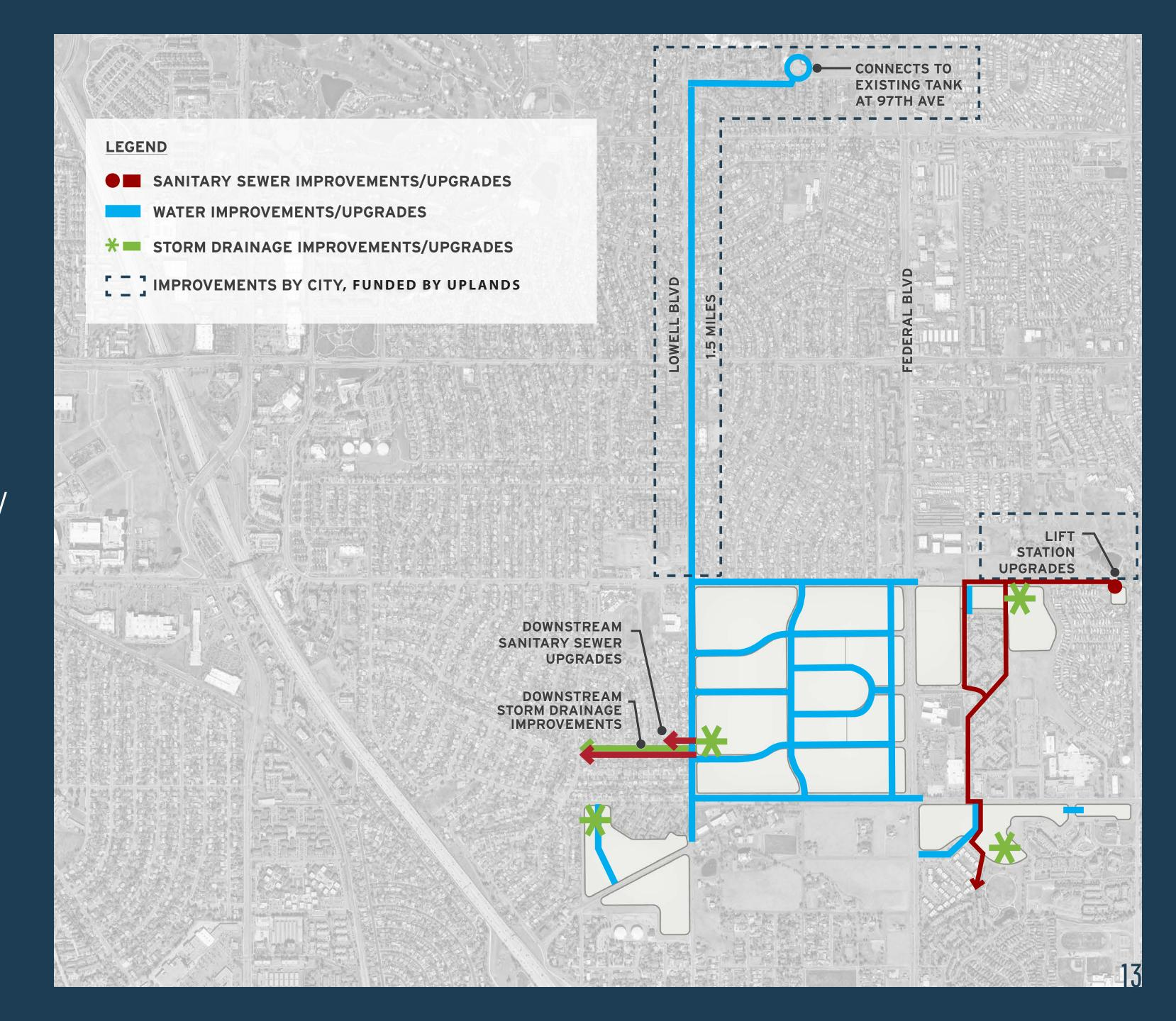
PRELIMINARY DEVELOPMENT PLAN COMMITMENTS

PRELIMINARY DEVELOPMENT PLAN

Public Improvements

Uplands provides \$40 million in infrastructure improvements (sewer, water, storm drainage, roads, etc), including:

- Fixes downstream deficiencies, upgrades/ improves emergency conditions at existing lift station and provides new connections for the community
- > Upsizes, strengthens and supplements water lines and fire needs
- Establishes and significantly reduces downstream stormwater detention and adds water quality to all parcels



PRELIMINARY DEVELOPMENT PLAN

Public Improvements

Storm Drainage

> Shaw Boulevard and Circle Drive



PRELIMINARY DEVELOPMENT PLAN

Bike and Pedestrian Connectivity

Uplands provides connections for existing and future residents to:

- > Existing schools
- Existing bus stops
- Existing and proposed park and recreational amenities
- Existing and proposed businesses and services



UPLANDS UPDATE

Public Land Dedication

11.00 ACRES

PARCEL A: NW

10.00 ACRES

PARCEL A: CENTRAL

6.06 ACRES

PARCEL B

3.00 ACRES

PARCEL C

4.24 ACRES

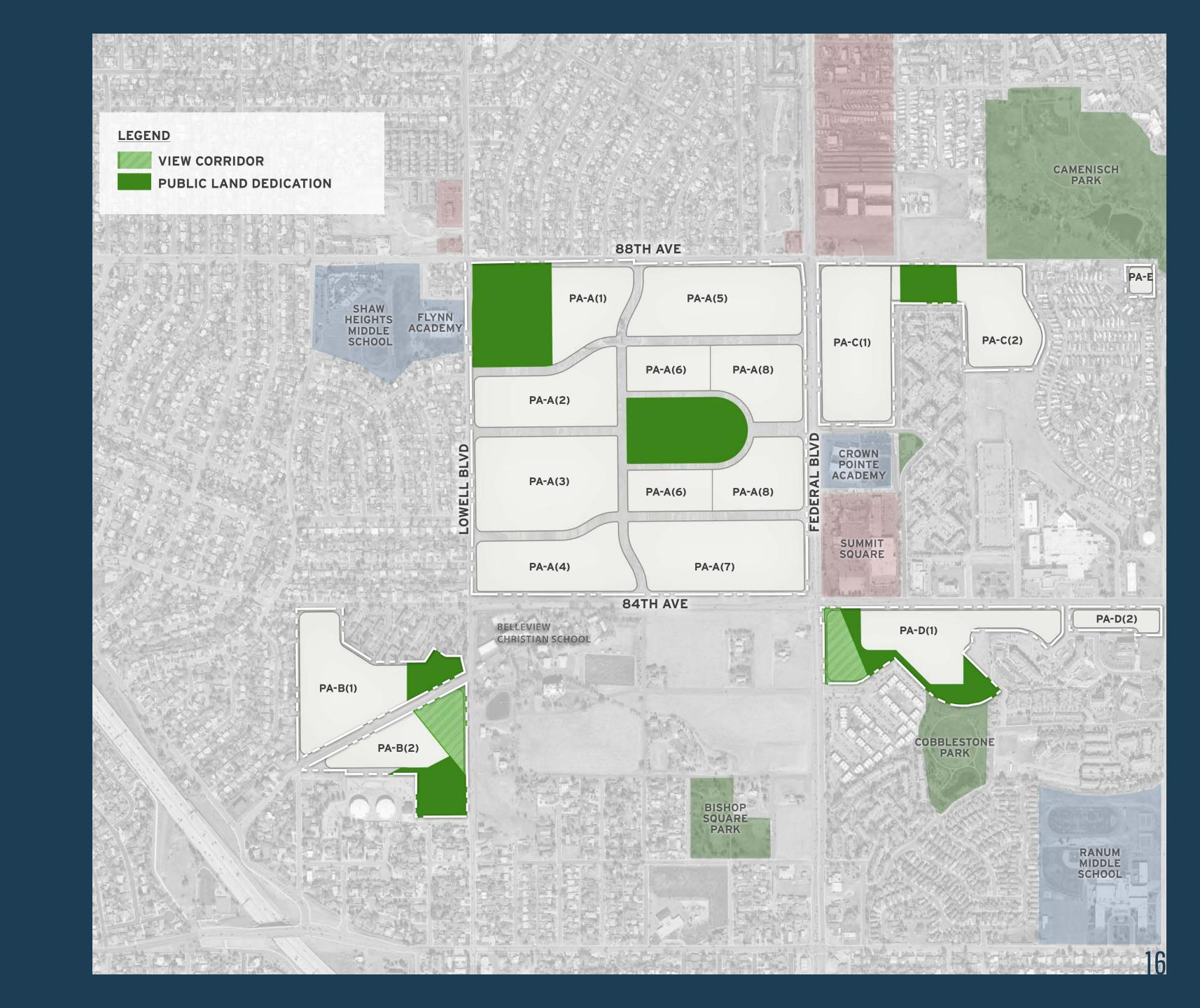
PARCEL D

34.30

TOTAL PUBLIC LAND DEDICATION

6.35 ACRES

VIEW CORRIDOR



DOCUMENTS APPROVED THROUGH PUBLIC PROCESS

- **✓** Preliminary Development Plan
- **✓** Master / Phase I Drainage Report
- **✓** Master Utility Study
- **✓** Traffic Impact Study
- **☑** Phase I Environmental Site Assessment
- **✓** Phase II Environmental Site Assessment
- **✓** Master Official Development Plan Parcel A
- **☑** Phase II Drainage Report Parcel A

ADMINISTRATIVE APPROVAL DOCUMENTS

- **☑** Onsite Grading & Erosion Control Approved
- Regional Pond & Shaw Boulevard Outfall
 - → Nearing CoW Approval
 - → Need final FEMA review of CLOMR Application
- **→** Parcel A Infrastructure Construction Documents
 - → Partially Approved, Nearing Full Approval
 - → Need final FEMA review of CLOMR Application
- **→** Federal Boulevard Construction Documents
 - → Nearing CoW Approval
 - → Nearing CDOT Approval
 - → Need final FEMA review of CLOMR Application
- Phase III Drainage Report
- Final Traffic Impact Study
- Filing No. 1 Final Plat

PRIOR DEVELOPMENT APPLICATIONS

- Comprehensive Plan Amendments
 - Parcels B, D, and E PLN18-0145 Approved 2-20-20
- Annexation
 - 3 Annexation Plats PLN18-0144 Approved 1-24-22
- Rezoning
 - All Parcels PLN18-0147 Approved 12-20-21
- Preliminary Development Plan
 - All Parcels PLN18-0146 Approved 12-20-21
- Official Development Plans
 - "Master" ODP for Parcel A PLN20-0081 Approved 12-20-21
 - ODP for Parcel B-1 PLN21-0031 Withdrawn March 2023
 - ODP for Parcel B-1 PLN23-0014 Approved 9-11-23
 - ODP for Parcel A-2 PLN23-0020 Approved 10-23-23



PRIOR DEVELOPMENT APPLICATIONS (CONT)

- Pre-application Meetings
 - Annex, Rezone, PDP, MODP PRE18-0039 July 2018
 - Parcel B-1 PRE20-0006 April 2020
 - Parcel B-1 PRE20-0026 September 2020
 - Parcel C-1 PRE22-0005 April 2022
 - Parcel C-2 PRE22-0010 May 2022
 - Parcel B-1 PRE22-0036 November 2022
 - Parcel C-1 PRE22-0037 December 2022
 - Parcels A-2 and A-4 PRE22-0039 December 2022
 - Parcel C-1 PRE22-0041 January 2023
 - Parcel A-7 PRE22-0043 January 2023
 - Parcel A-7 PRE23-0024 June 2023
 - Parcel B-2 PRE23-0034 August 2023



PRIOR DEVELOPMENT APPLICATIONS (CONT)

- Pre-application Meetings
 - Parcels A-1 and A-5 PRE23-0036 August 2023
- Concept Plan Reviews
 - Parcel A-7 PRE23-0024 8-21-23
 - Parcels A-1 and A-5 PRE23-0036 10-2-23

CURRENT DEVELOPMENT APPLICATIONS

- Preliminary Development Plan Amendment
 - PDP Amendment PLN22-0052
- Official Development Plans and Amendments
 - "Master" ODP Amendment for Parcel A PLN22-0090
 - ODP for Parcel C-1, Block 4 PLN23-0043
 - ODP for Parcel A-4 PLN23-0060
 - ODP for Parcel C-2 PLN23-0061
 - ODP for Parcel C-1, Blocks 1 and 3 PLN23-0072
 - ODP for Parcel A-1 PLN23-0094
- Concept Plan Reviews
 - Parcel B-2 PRE23-0034 Scheduled for 12-11-23



PRIOR ENGINEERING APPLICATIONS

Land Disturbance Permit (LDP)

Early Grading and Erosion Control Plan

- Give Owner, or representative, ability to grade more than one acre in conformance with the associated over lot grading as accepted in conformance to all City Standards and Specifications
- Doesn't no give Owner, or representative, ability to cause any land disturbance within the 100-year floodplain.
- City has enforced an additional 100' buffer from the existing surveyed 100-year floodplain to further prevent grading activity to impact the floodplain.

CURRENT ENGINEERING APPLICATIONS (CONT)

Land Disturbance Permit (LDP)

Uplands Filing No. 1 - Federal Boulevard Improvements CDs (Parcel A) Uplands Filing No. 1 - Shaw Boulevard Outfall CDs (Parcel A)

- Pending acceptance of the Uplands Filing No. 1 Phase III Drainage Report
- Pending acceptance of the Uplands Traffic Impact Study
- Pending acceptance of the Conditional Letter of Map Revision (CLOMR)
- Pending acceptance of the Surety associated with the Public Improvement Agreement (PIA)

Uplands Filing No. 1 - "Master" Civil CDs (Parcel A)

• Staff and Developer are working on a Phasing Plan to bring Public Improvements outside of the Floodplain to the Community



CURRENT ENGINEERING APPLICATIONS (CONT)

Reports and Studies

Uplands Filing No. 1 Phase III Drainage Report

- Mile High Flood District (MHFD) is assisting Staff in reviewing the Phase III Drainage Report and Civil CDS to ensure the proposed water quality and detention facility is eligible for their Maintenance Eligibility Program (MEP)
- Acceptance of the Conditional Letter of Map Revision (CLOMR)
- The review of the CLOMR is led by MHFD

Conditional Letter of Map Revision (FEMA/MHFD)

- City Staff is assisting with the facilitation of this review; however, acceptance is a Federal approval
- Mile High Flood District is the reviewing agency on behalf of FEMA

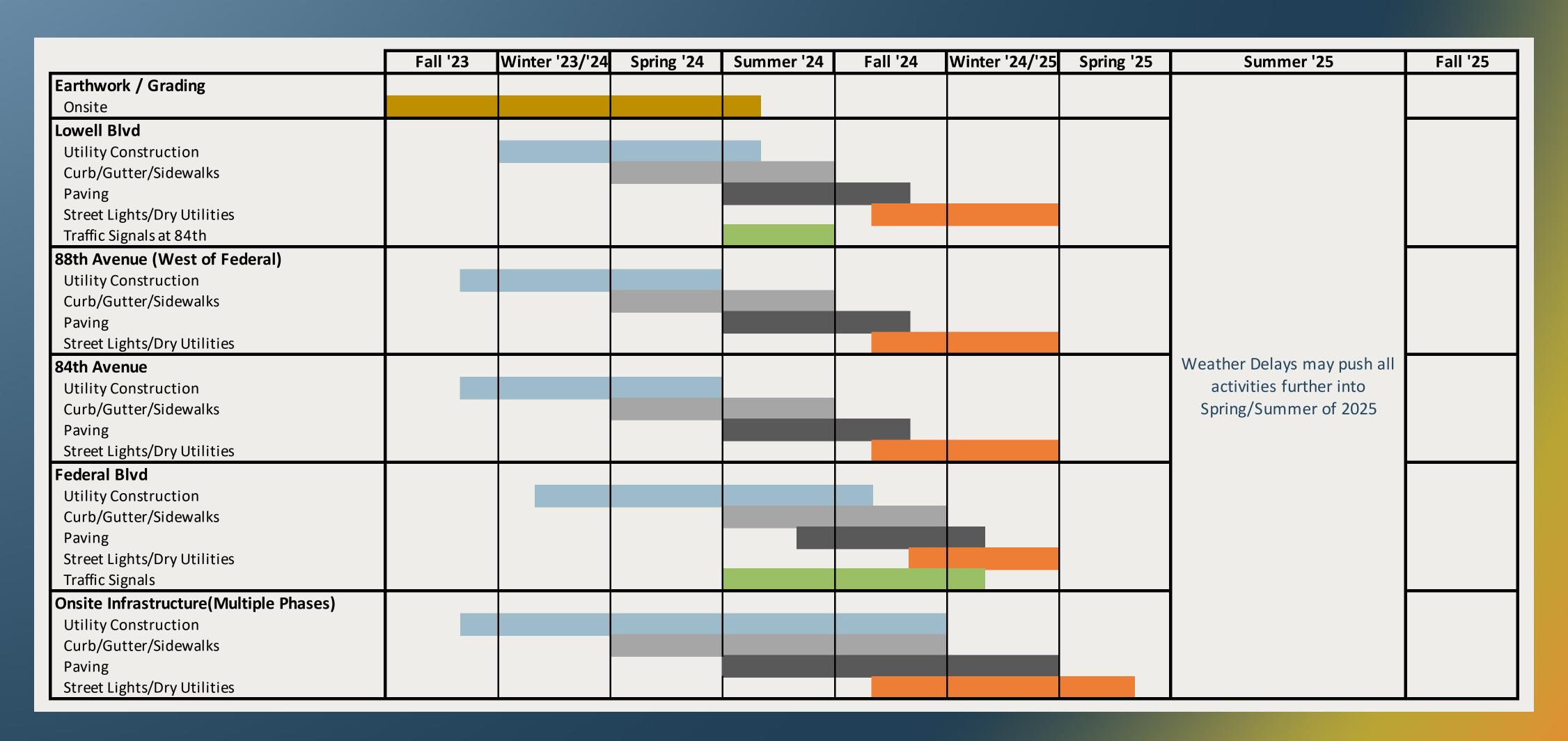
Uplands Traffic Impact Study

- Staff along with CDOT are continuing to ensure that the data provided with the Traffic Impact Study (TIS) are in compliance City and State regulations
- The conclusions from this Study have been incorporated into the Developer's Public Improvements responsibilities.




PHASE 1 IMPROVEMENTS FALL/WINTER 2023

PHASING/TIMING



PHASING/TIMING







NOVEMBER 2023

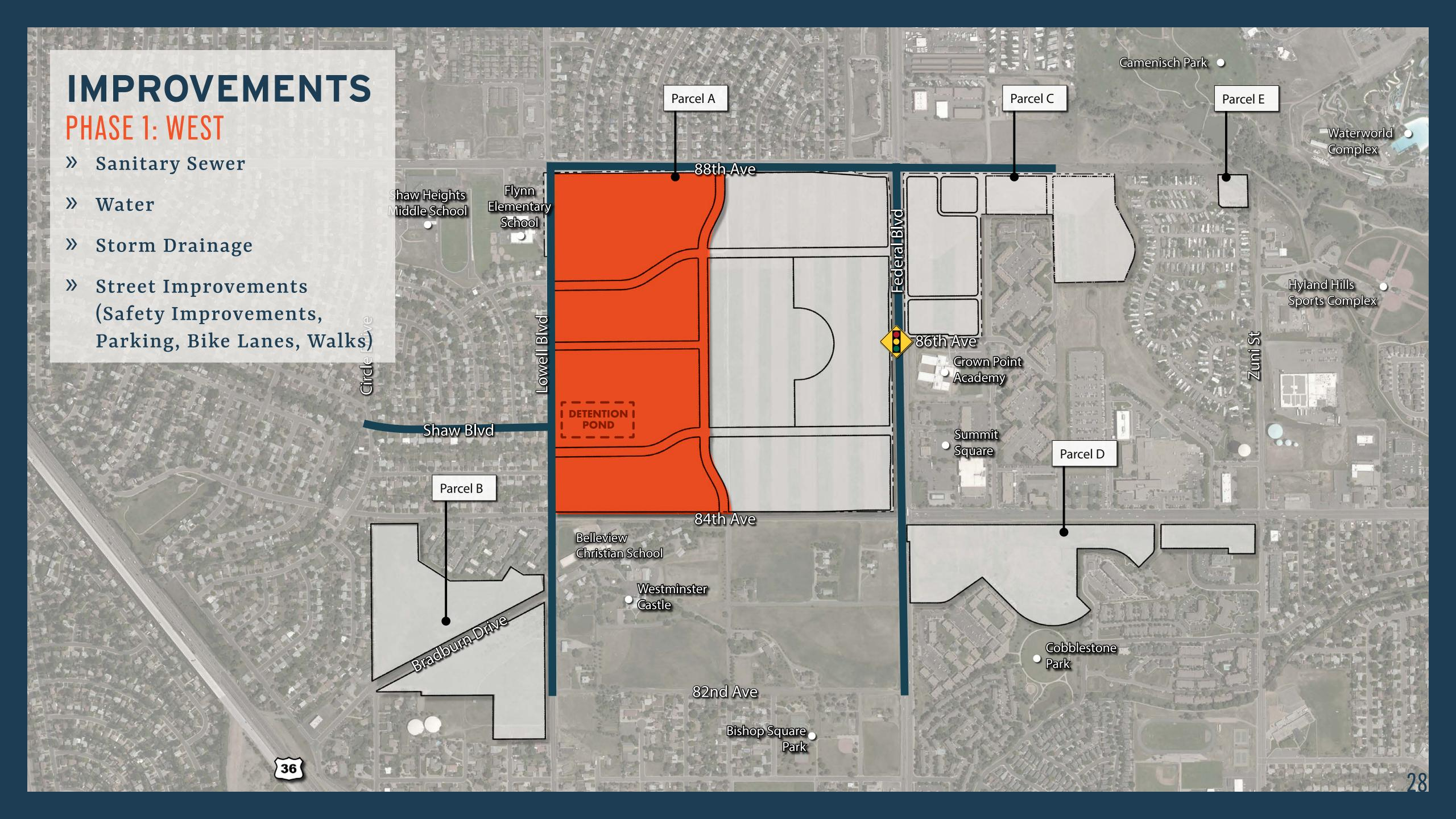
- » Demolition substantially completed onsite.
- » Erosion Control and Grading operations are underway and will continue for the next couple months.
- Design plans are nearing completion for Federal, Parcel A and ShawOutfall.

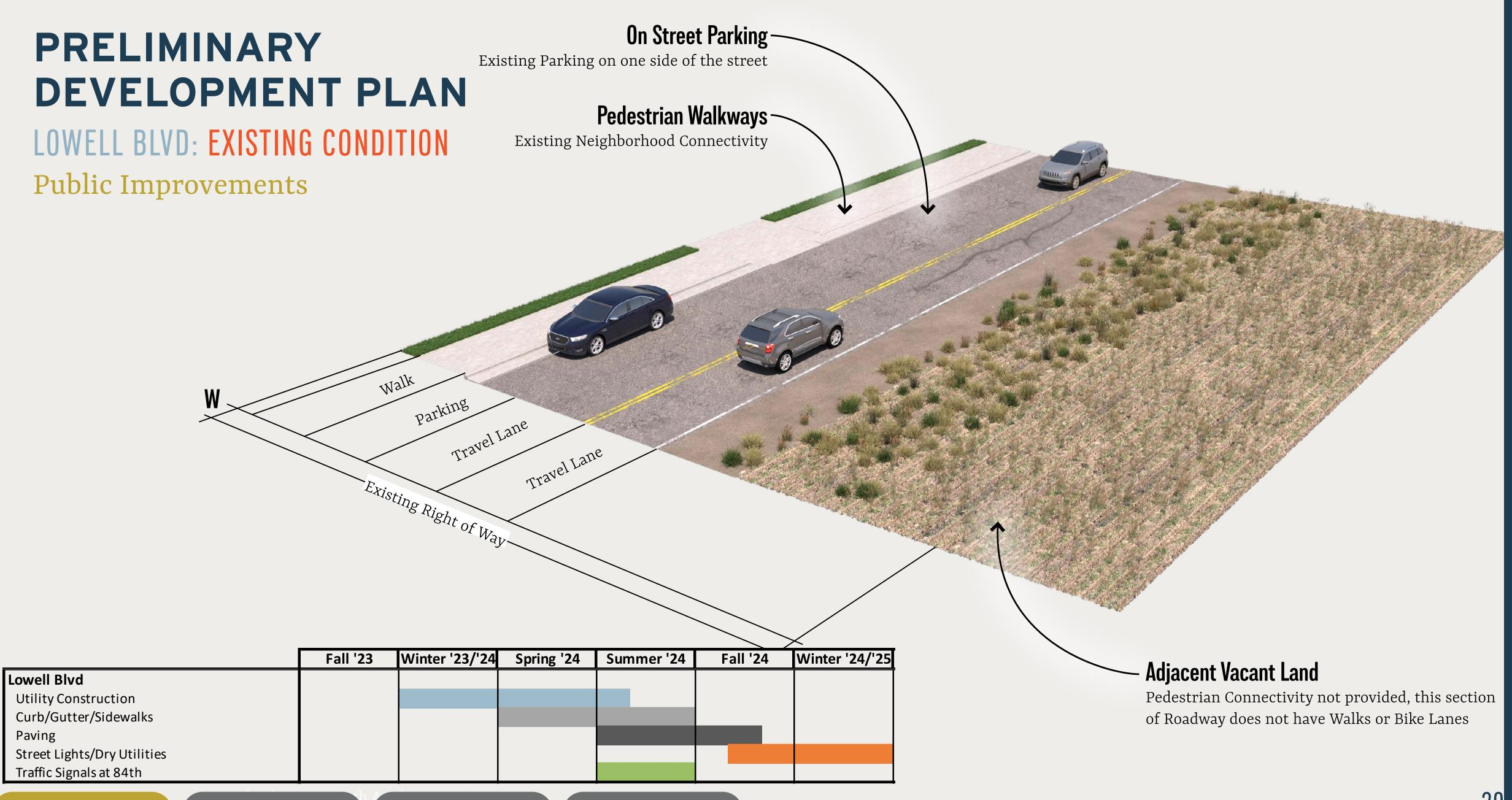
DECEMBER - FEBRUARY

- Parcel A internal utility (sanitary sewer, storm drainage, water) infrastructure starting and continuing throughout the next year.
- » Utility work within 84th, 88th, Lowell and Federal.
- » Some roadway widening and improvements will occur as weather allows.
- » City and Uplands is working on focused improvements at 84th and Lowell to expedite intersection improvements.

WINTER 2024

- Overall Grading operations should be close to wrapping up.
- » Perimeter Roadway widening and improvements continuing.
- » Parcel A internal infrastructure improvements continuing.
- » Parcel B Erosion and Grading commencing.





1. LOWELL BLVD 2. 88TH AVE 3. FEDERAL AVE 4. 84TH AVE

PRELIMINARY **DEVELOPMENT PLAN**

LOWELL BLVD: WITH IMPROVEMENTS

Public Improvements

Adds to east and west sides adjacent to **Uplands:**

- On-street parking (east side)
- 5' bike lanes w
- 6' planted tree lawn (east side)
- 10' sidewalk (east side)
- 8' sidewalk between 82nd & 84th (west side)
- Existing sidewalk between 84th & 88th (west side)

Lowell Street Improvements

Ex. Walk 4-5'

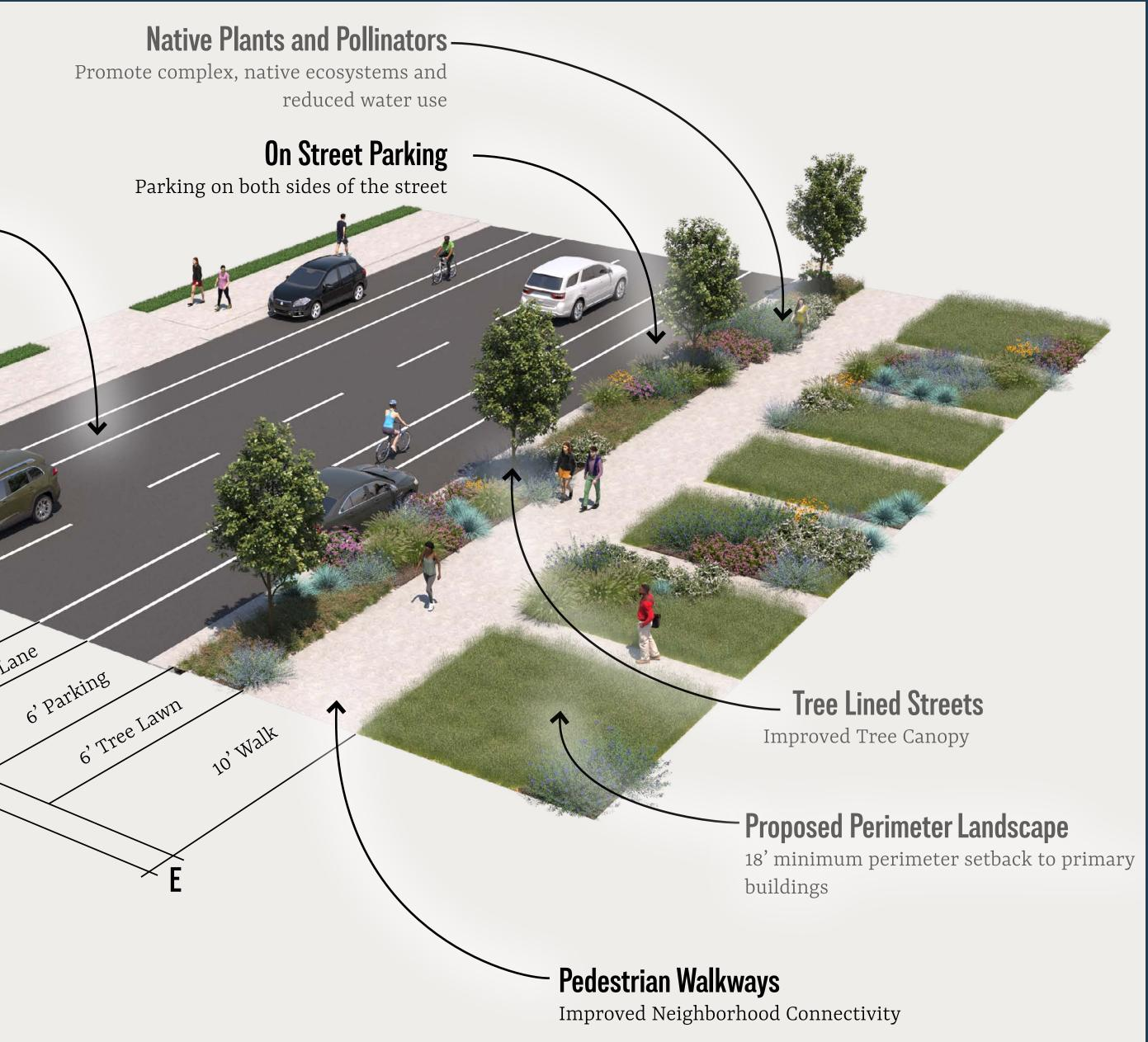
6' Parking

77' R.O.W.

5' Bike Lane

10.5' Travel Lane

(84th Ave. To 88th Ave.) 77' Right of Way



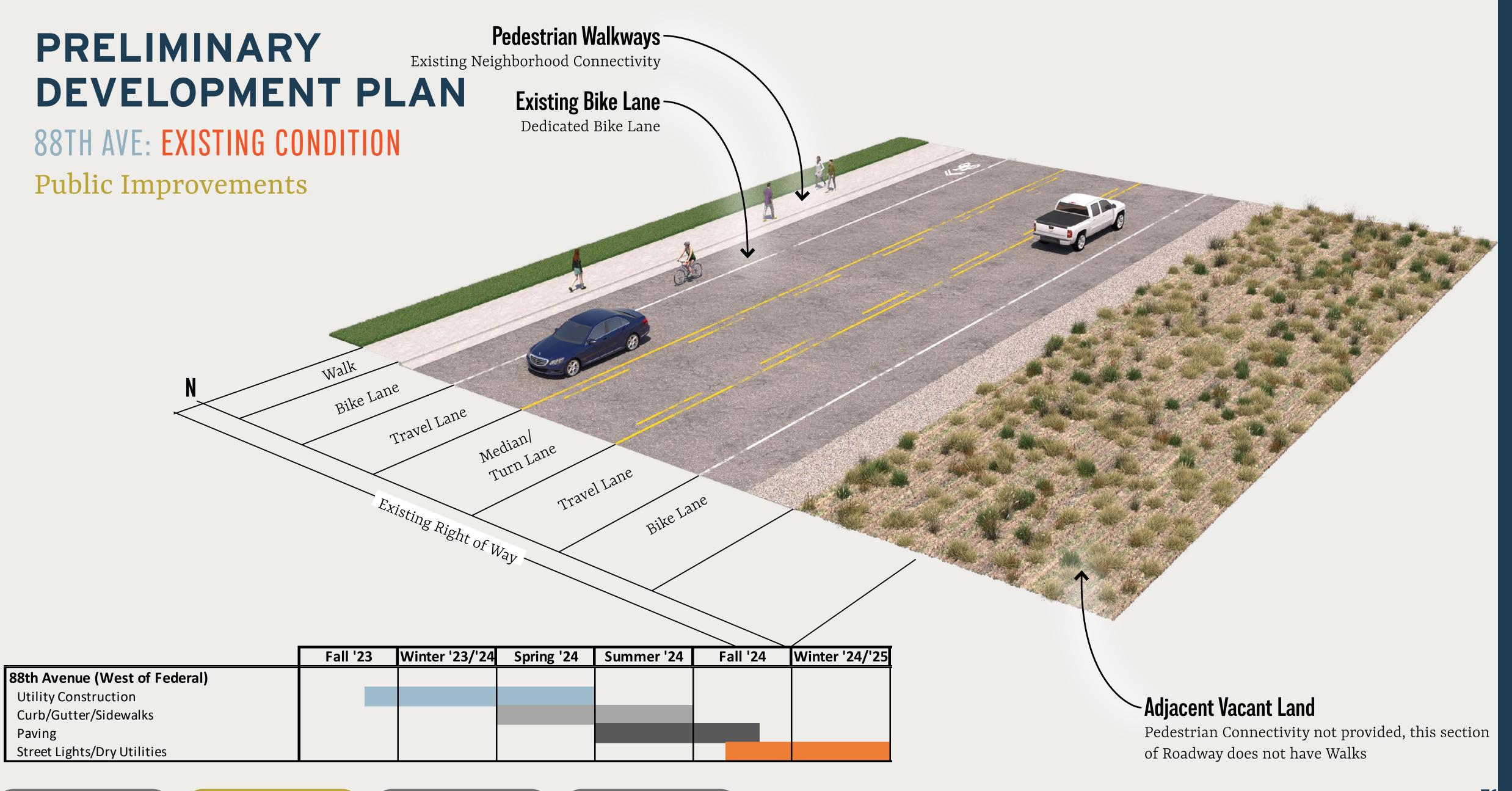
Landscape is conceptual and subject to change. Landscape will be installed with adjacent development parcels per Official Development Plans.

30

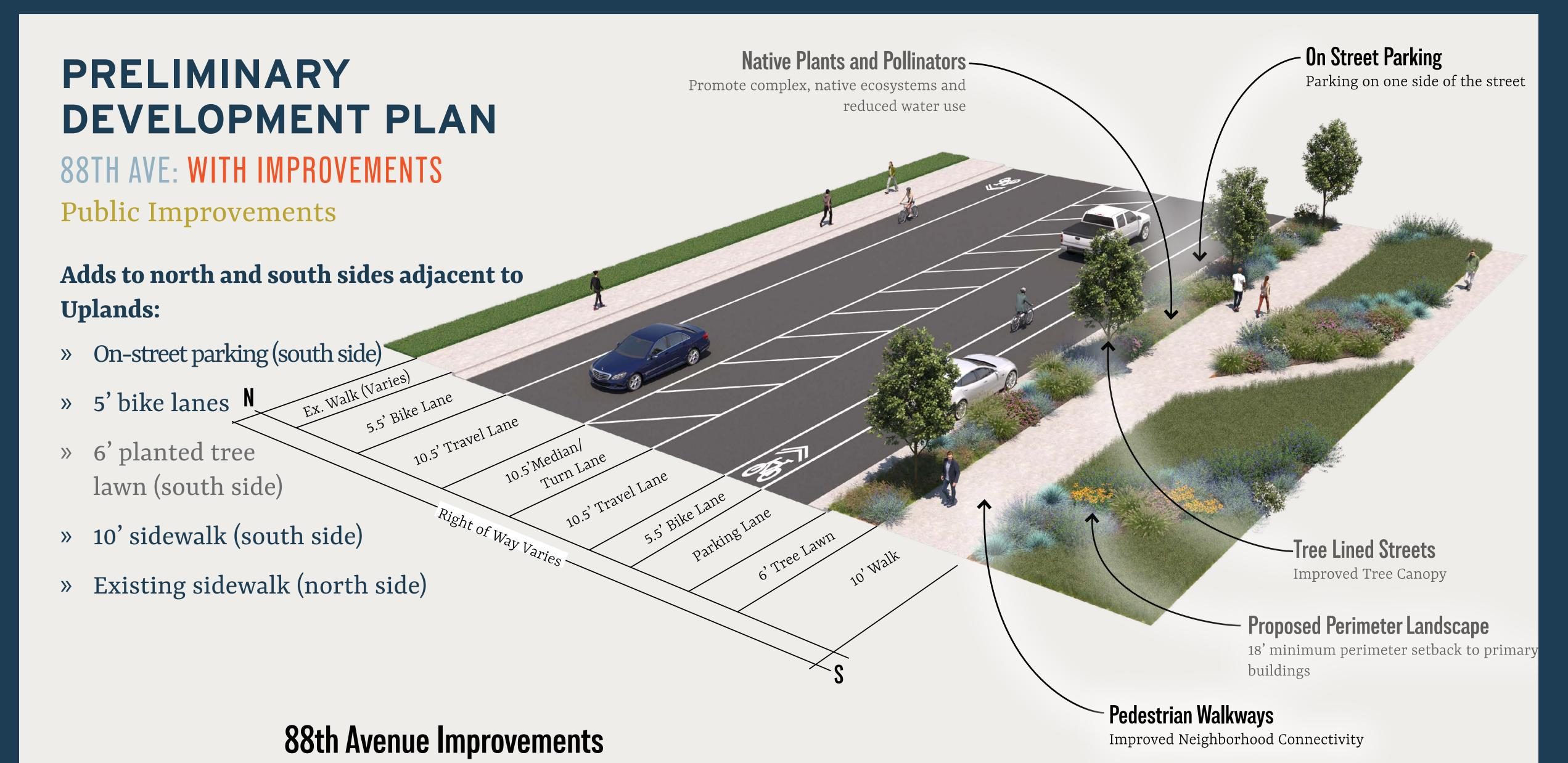
On Street Bike Lanes -

Dedicated Bike Lanes

10.5' Travel Lane



1. LOWELL BLVD 2. 88TH AVE 3. FEDERAL AVE 4. 84TH AVE

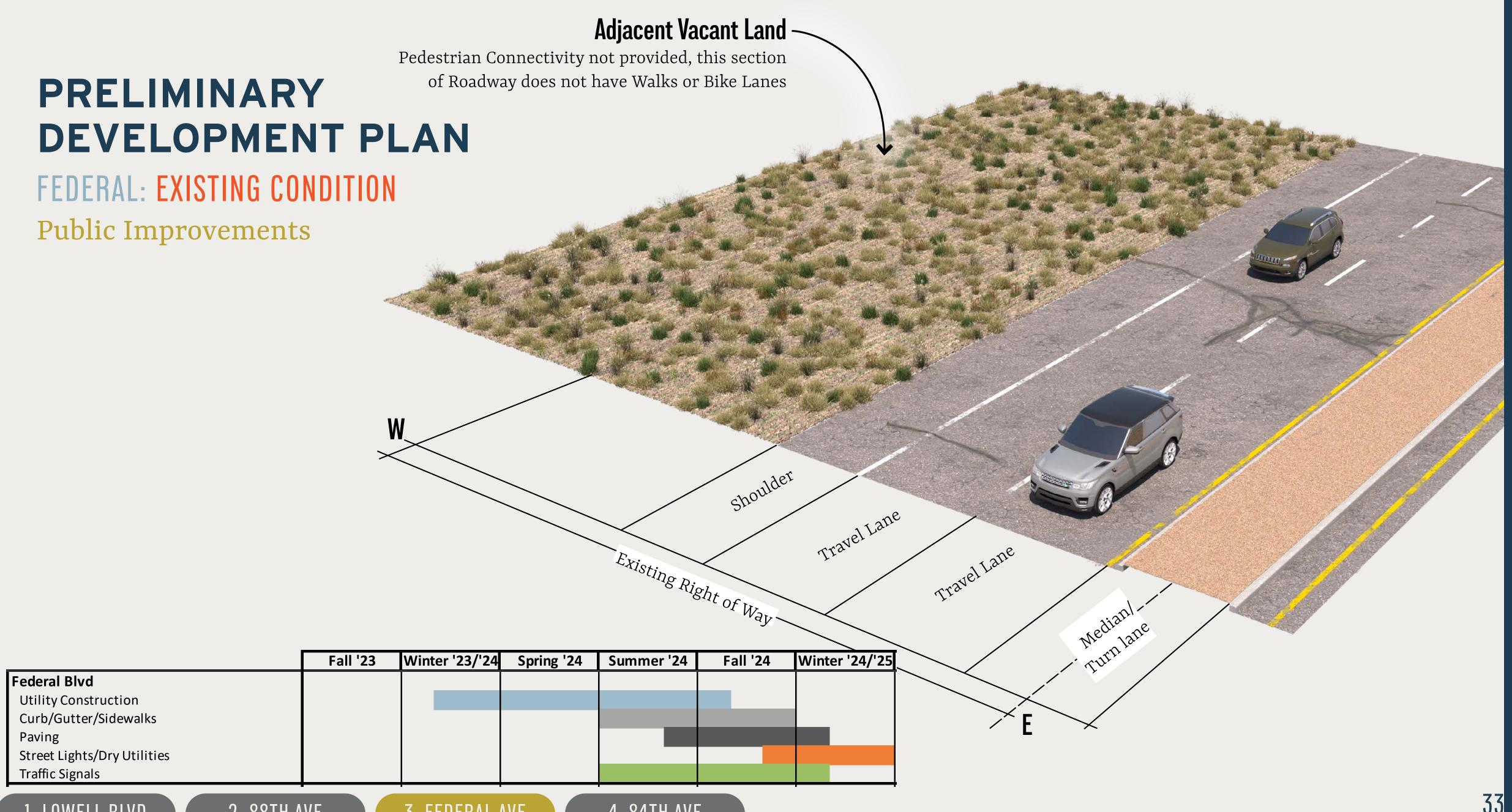


(Lowell Blvd. to Federal Blvd.)
Right of Way Varies

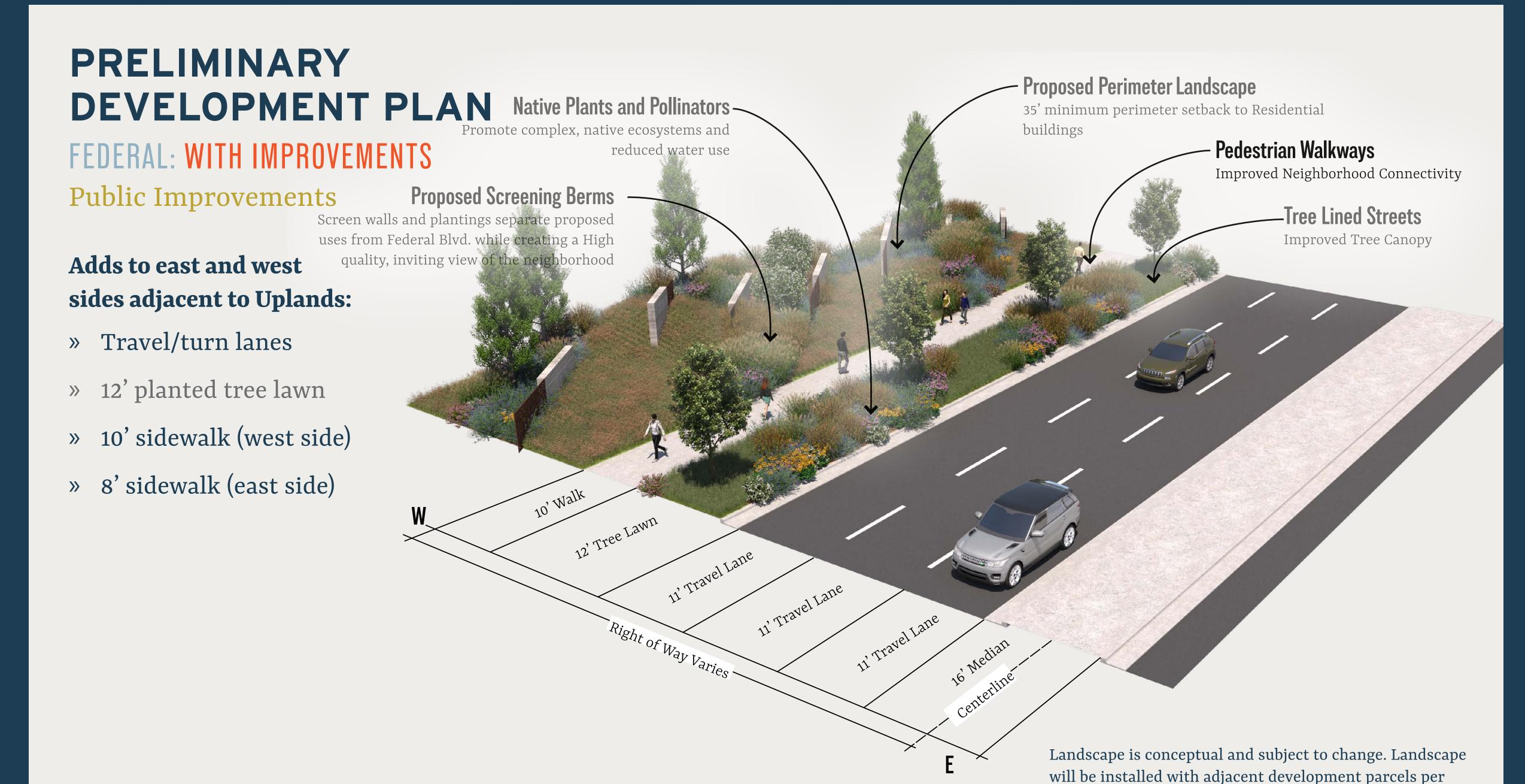
Landscape is conceptual and subject to change. Landscape will be installed with adjacent development parcels per Official Development Plans.

32

1. LOWELL BLVD 2. 88TH AVE 3. FEDERAL AVE 4. 84TH AVE

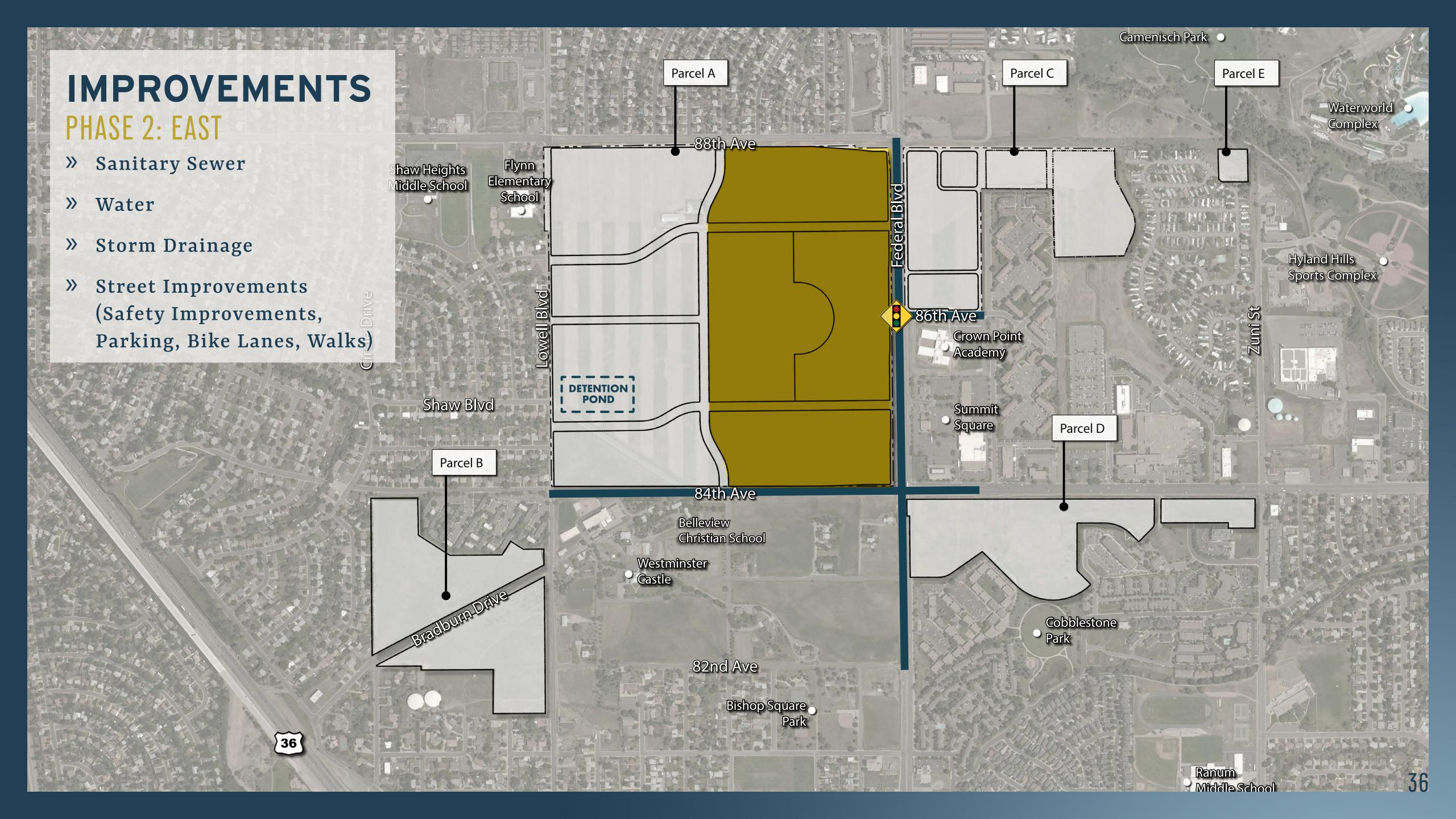


2. 88TH AVE 3. FEDERAL AVE 1. LOWELL BLVD 4. 84TH AVE

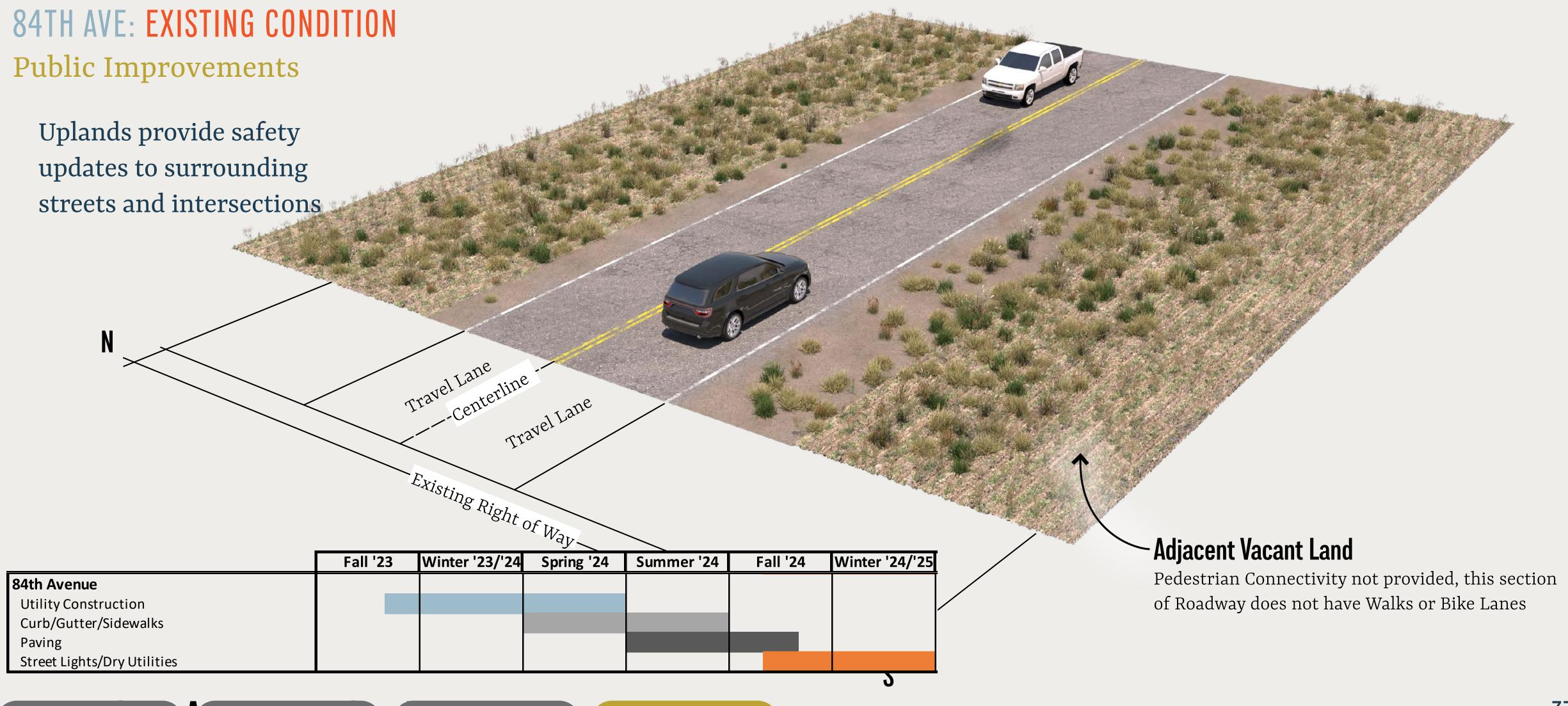


1. LOWELL BLVD 2. 88TH AVE 3. FEDERAL AVE 4. 84TH AVE

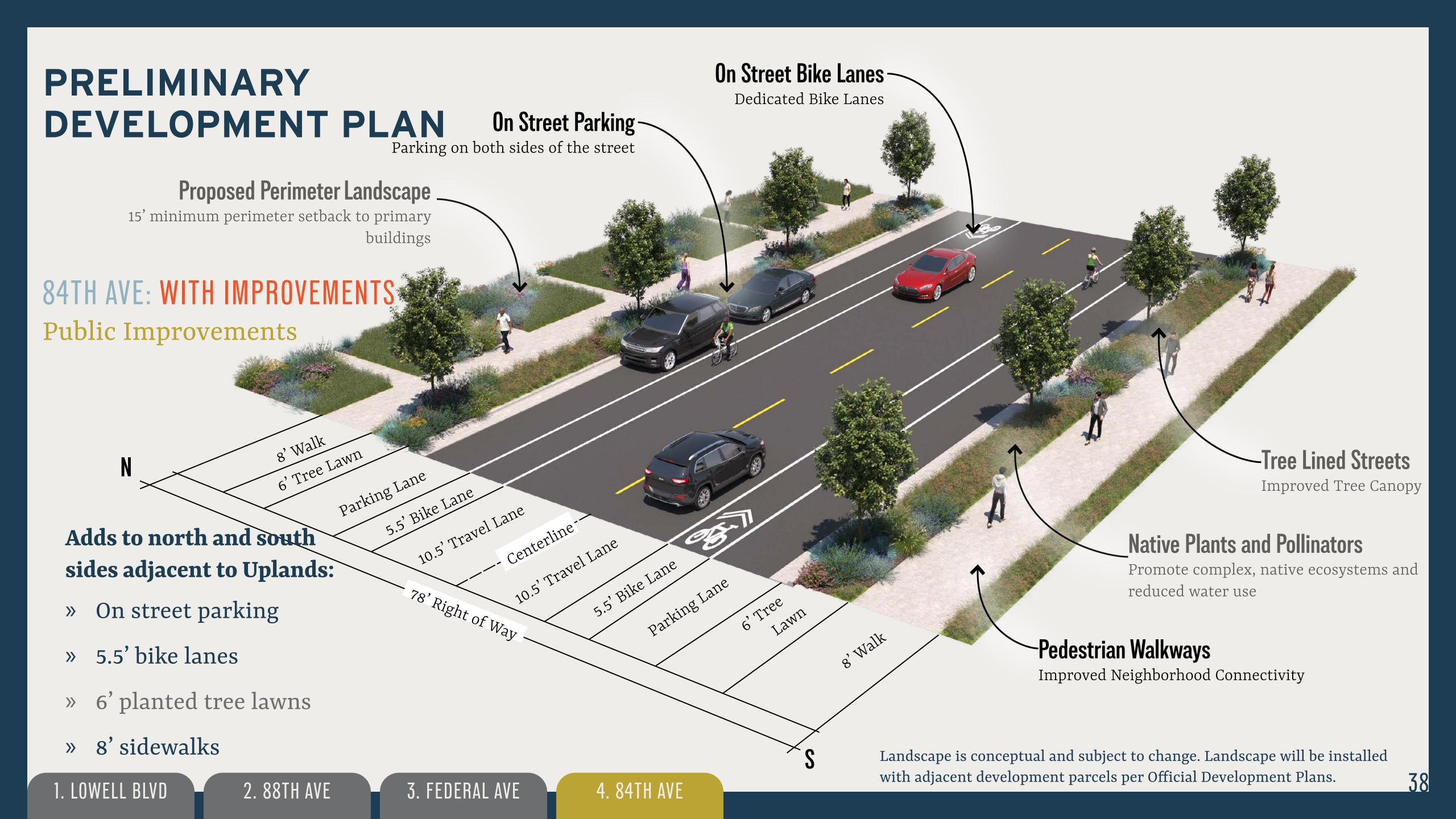
PHASE 2 IMPROVEMENTS



PRELIMINARY DEVELOPMENT PLAN



1. LOWELL BLVD 2. 88TH AVE 3. FEDERAL AVE 4. 84TH AVE



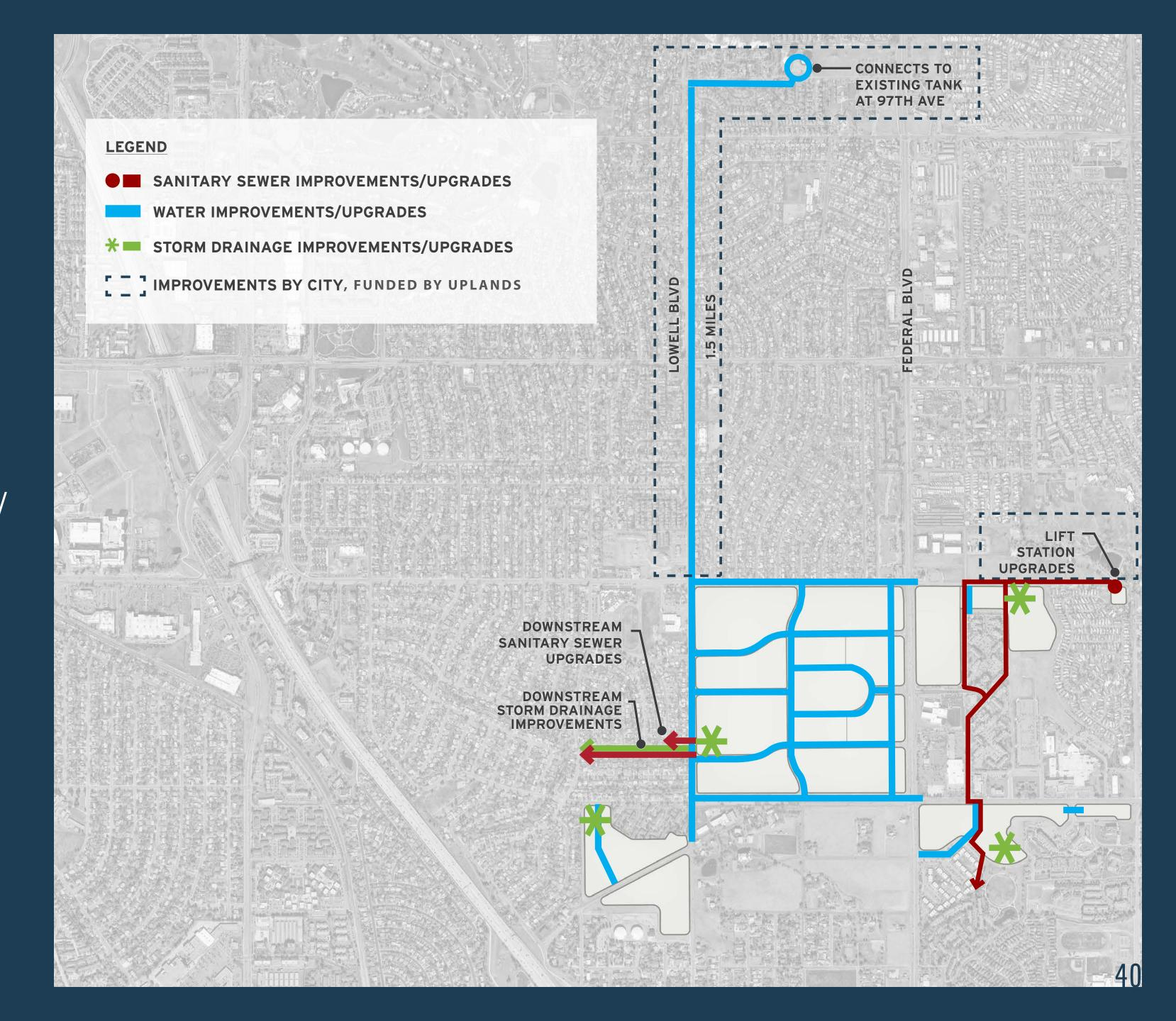
SUMMARY

PRELIMINARY DEVELOPMENT PLAN

Public Improvements

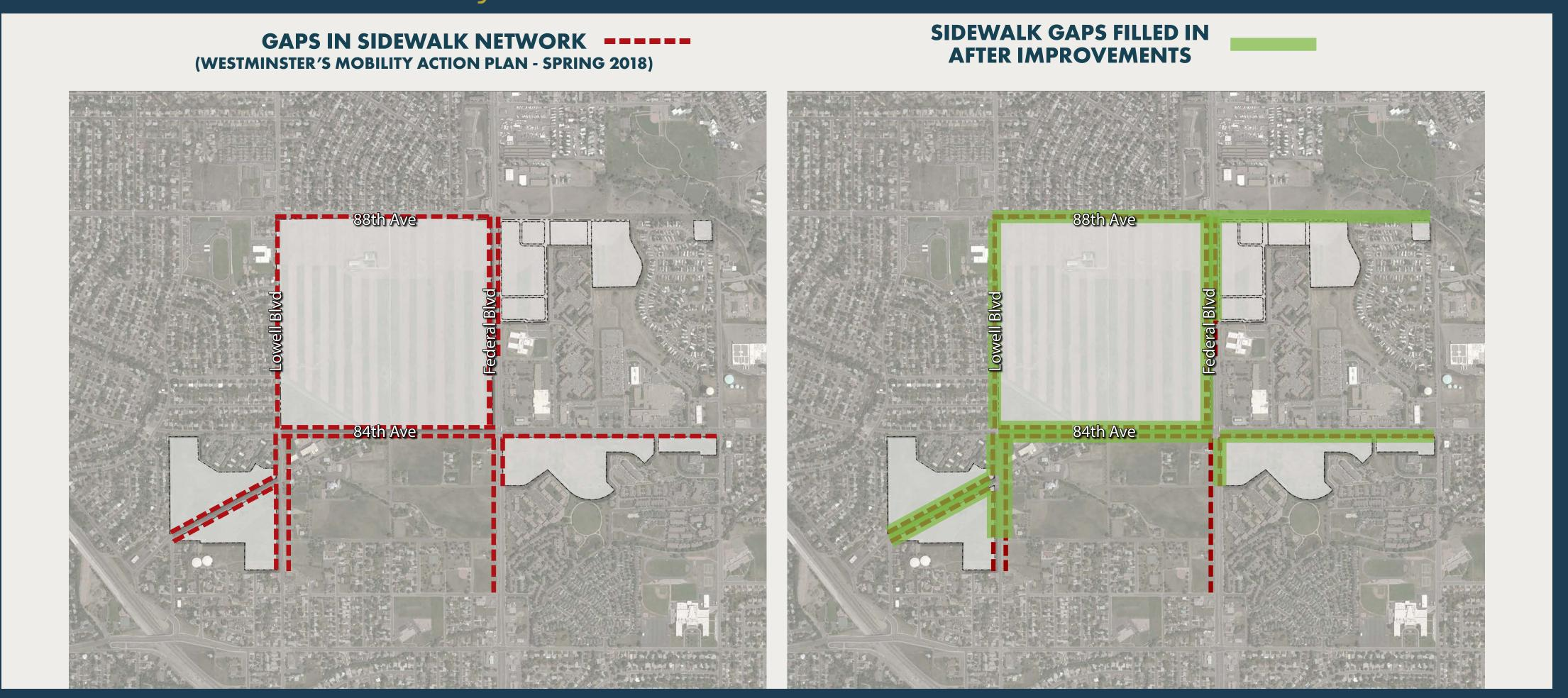
Uplands provides \$40 million in infrastructure improvements (sewer, water, storm drainage, roads, etc), including:

- Fixes downstream deficiencies, upgrades/
 improves emergency conditions at
 existing lift station and provides new
 connections for the community
- > Upsizes, strengthens and supplements water lines and fire needs
- Establishes and significantly reduces downstream stormwater detention and adds water quality to all parcels



PDP COMMITMENTS:

Bike and Pedestrian Connectivity

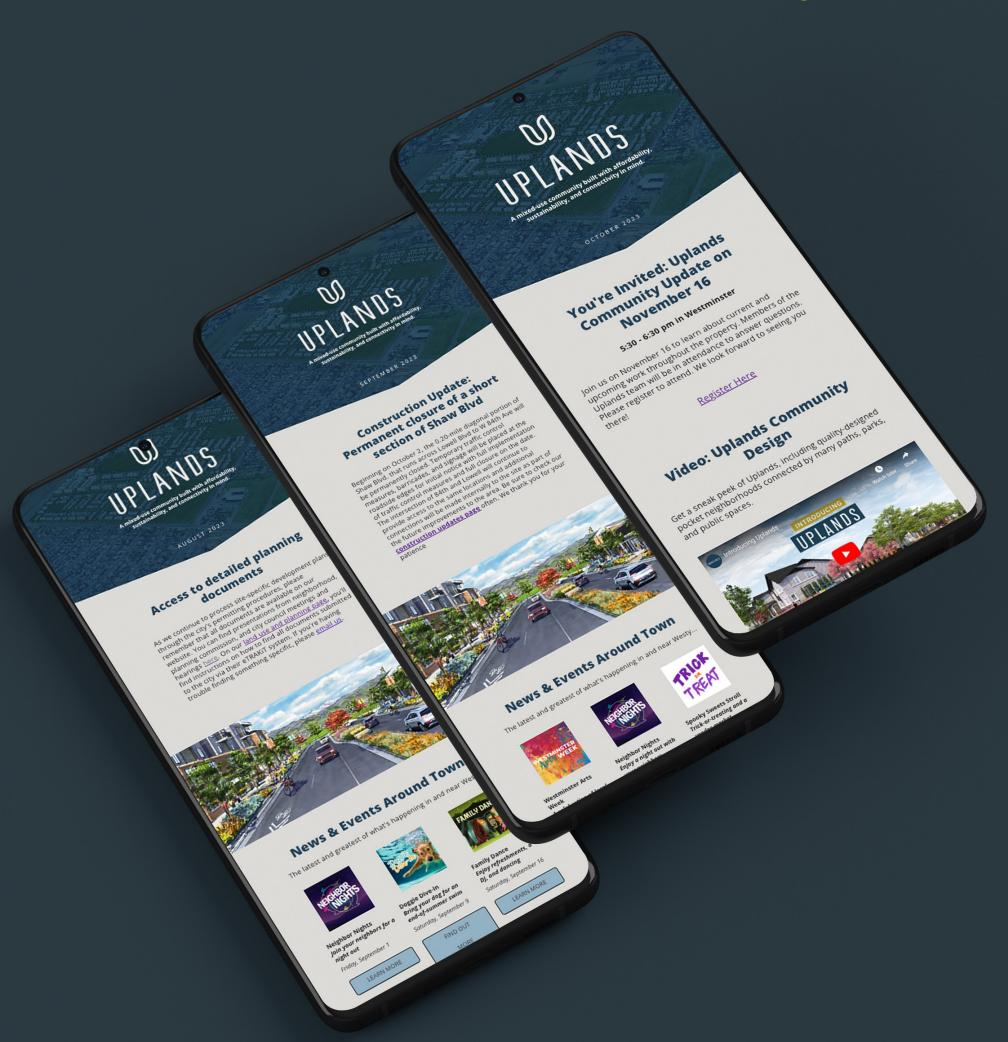




Louisville 470 Empire Rd CITY'S DEVELOPMENT REVIEW MAP VISIT ONLINE AT: WESTMINSTERCO.GOV E 144th Ave Superior CHP at RCF W 136th Ave Thorncreek Golf Course Coalton, Rd-W 128th Ave Eastlake Broomfield Coyote Ridge Rocky N5636thin . -Open-Space Northglenn Metropolitan 5476 ft W 1112th Ave E 112th W 104th Ave E 104th Av W 104th Ave W 100th Ave Thornton Standley Lake Westminsters Regional Park Federal Heights E 88th W 84th Ave Leyden 121 yden lunction W 80th Ave CurrentDevelopments Sherrelwood **Proposed & Current Developments** 25 **Project Completed** 36 W 72nd Ave **Under Construction Project Approved** 121 **Under Review** Concept Plan Review (CPR) Berkley Arvada E 58th Av

STAY IN THE KNOW

Subscribe to the Monthly Newsletter



WUPLANDS COLORADO. COM



BACKUP SLIDES

ENVIRONMENTAL

> ENVIRONMENTAL SITE ASSESSMENTS

- Phase I
 - → Completed a Phase I ESA for the entire Uplands site
 - → Identified the northwest corner of Parcel A for additional study
- Phase II
 - → Completed a Phase II ESA for the northwest corner of Parcel A

> FINDINGS & RECOMMENDATIONS

> Findings:

Elevated levels of VOCs (Volatile Organic Compounds) in northwest corner of Uplands community

Recommendations:

If buildings are proposed in northwest corner: vapor mitigation system (similar to a radon collection system) is recommended to be installed for any future buildings

If no buildings are proposed in the northwest corner: no further action or mitigation efforts are recommended