



MARCUS PACHNER
The Pachner Company



BONNIE NIZIOLEK Norris Design



CHAD ELLINGTON

Peak Development



TODD JOHNSON
Terra Forma Solutions

# OVERVIEW

### Agenda

- 1 INTRODUCTIONS
  Meet the Team
- 2 VICINITY MAP
- 7 PUBLIC NOTICE Map & Delivery
- 4 INFRASTRUCTURE IMPROVEMENTS



# PUBLIC NOTICE MAP & DELIVERY



FOLLOWED CITY STANDARD NEIGHBORHOOD MEETING MAILING REQUIREMENTS



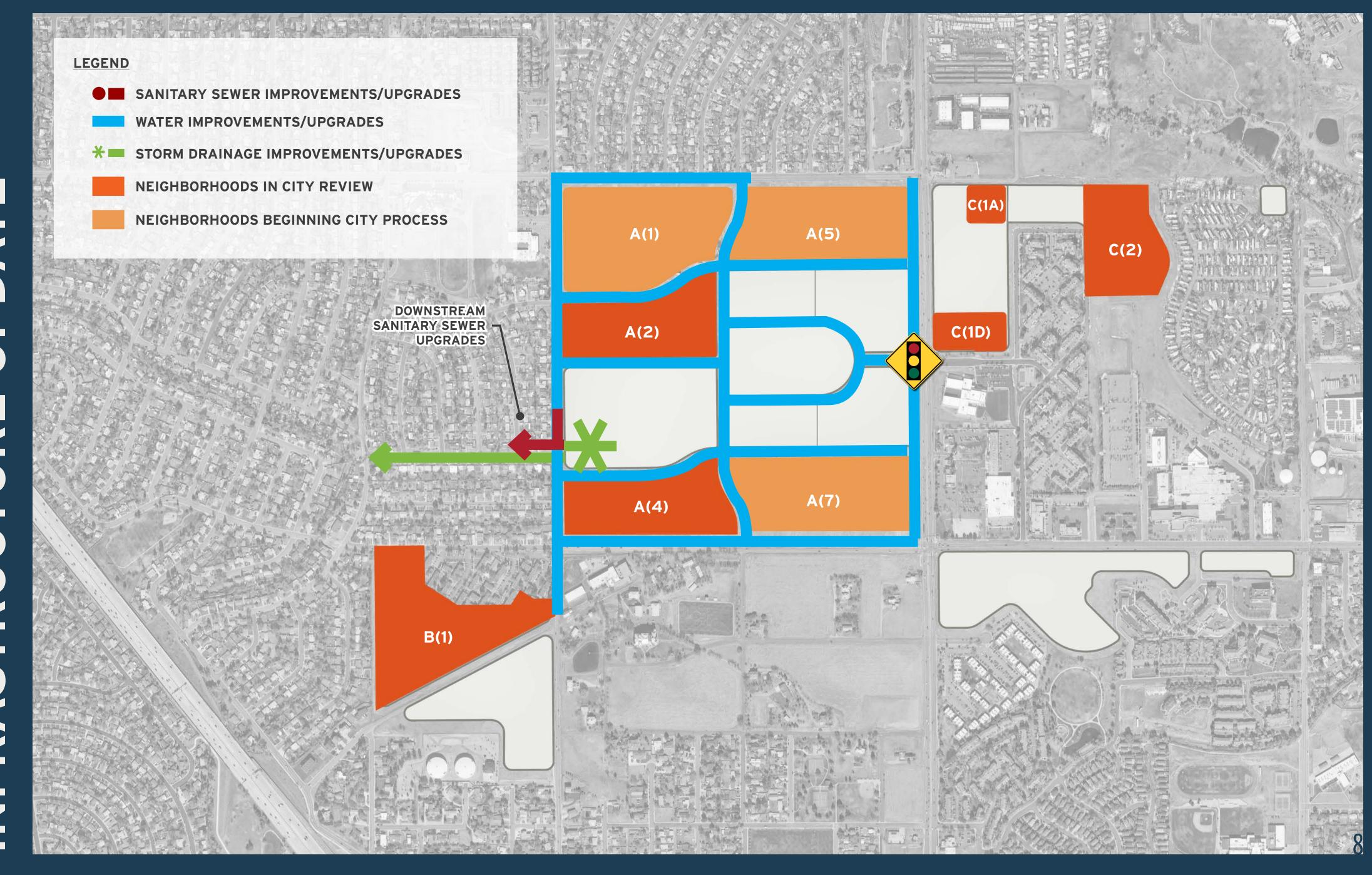
# NUMBER OF NOTIFICATIONS SENT

+/- 1,895 to those within 1,000 feet of the site



# UPLANDS UPDATE



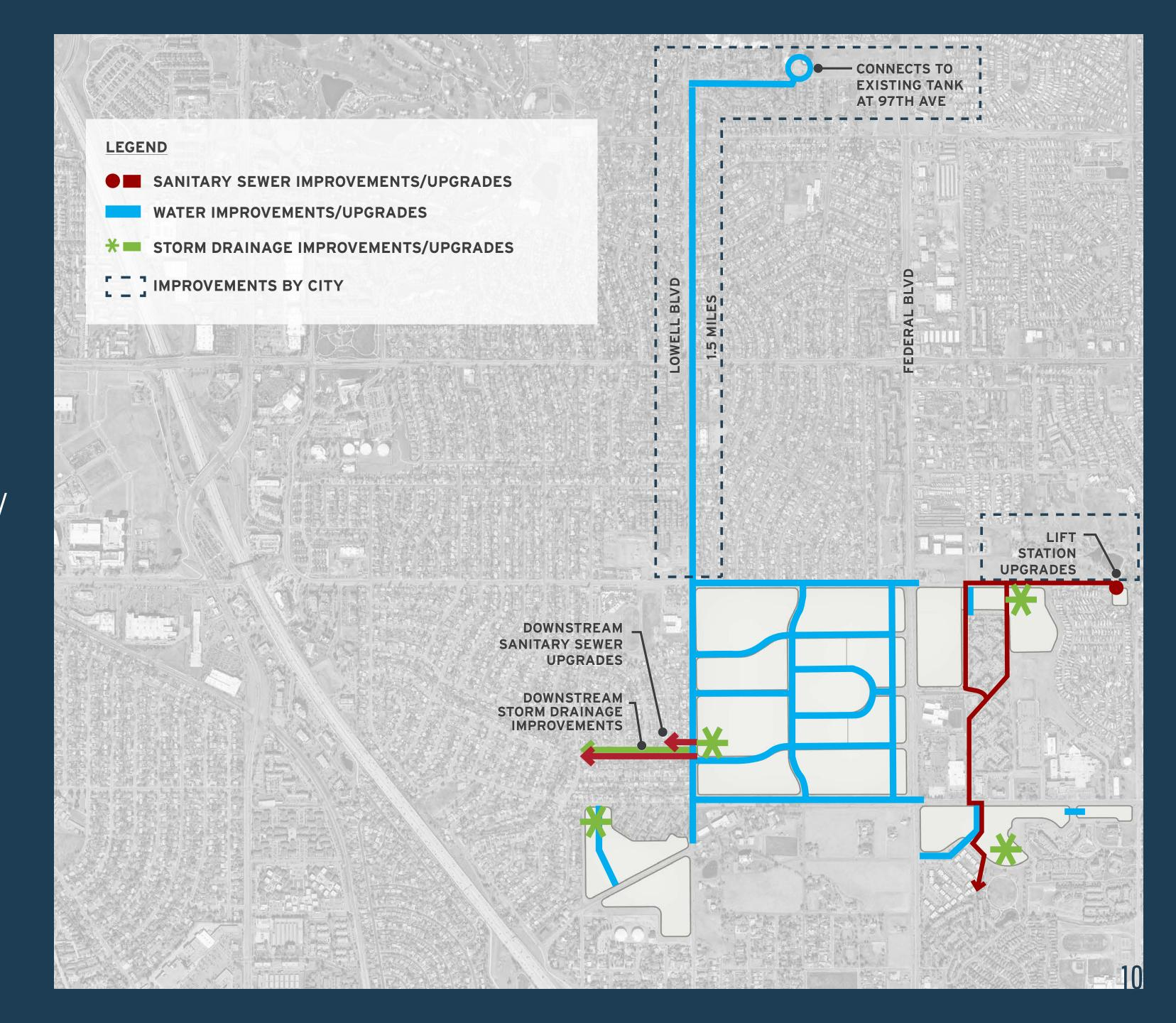


### PRELIMINARY DEVELOPMENT PLAN COMMITMENTS

Public Improvements

Uplands provides \$40 million in infrastructure improvements (sewer, water, storm drainage, roads, etc), including:

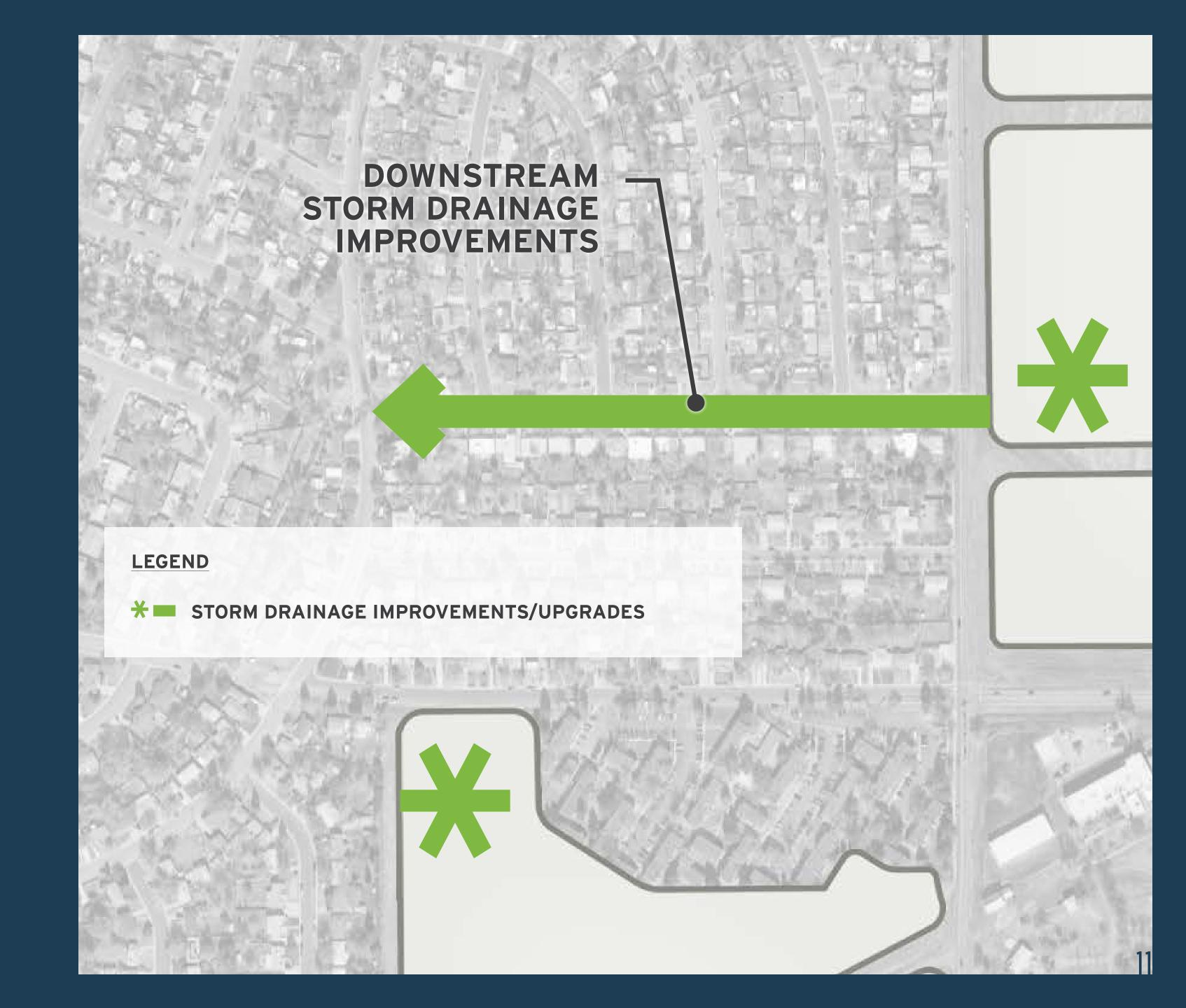
- Fixes downstream deficiencies, upgrades/ improves emergency conditions at existing lift station and provides new connections for the community
- > Upsizes, strengthens and supplements water lines and fire needs
- Establishes and significantly reduces downstream stormwater detention and adds water quality to all parcels



Public Improvements

#### **Storm Drainage**

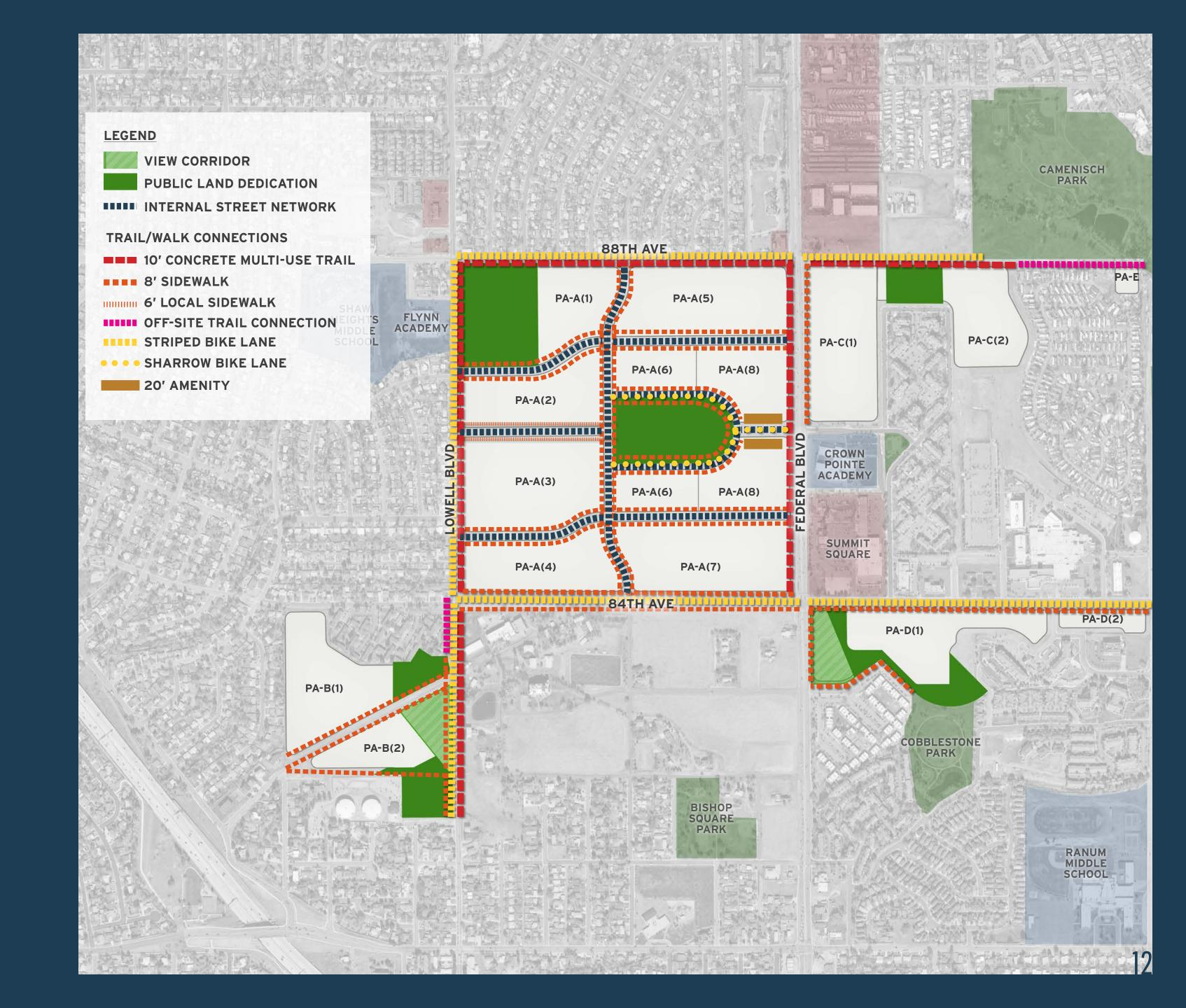
> Shaw Boulevard and Circle Drive



Bike and Pedestrian Connectivity

Uplands provides connections for existing and future residents to:

- > Existing schools
- > Existing bus stops
- Existing and proposed park and recreational amenities
- Existing and proposed businesses and services



### UPLANDS UPDATE

Public Land Dedication

11.00 ACRES

PARCEL A: NW

10.00 ACRES

PARCEL A: CENTRAL

6.06 ACRES

PARCEL B

3.00 ACRES

PARCEL C

4.24 ACRES

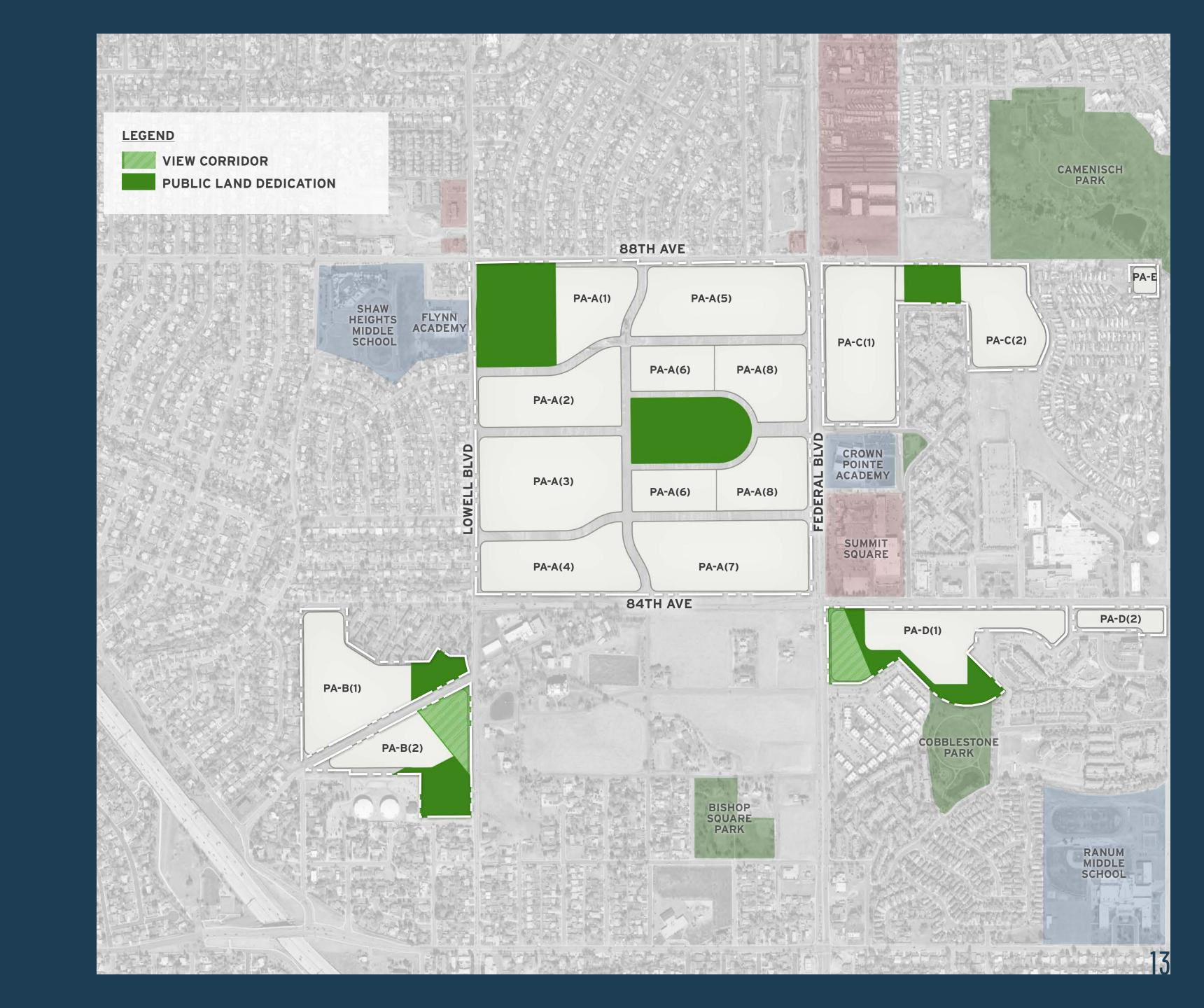
PARCEL D

34.30

TOTAL PUBLIC LAND DEDICATION

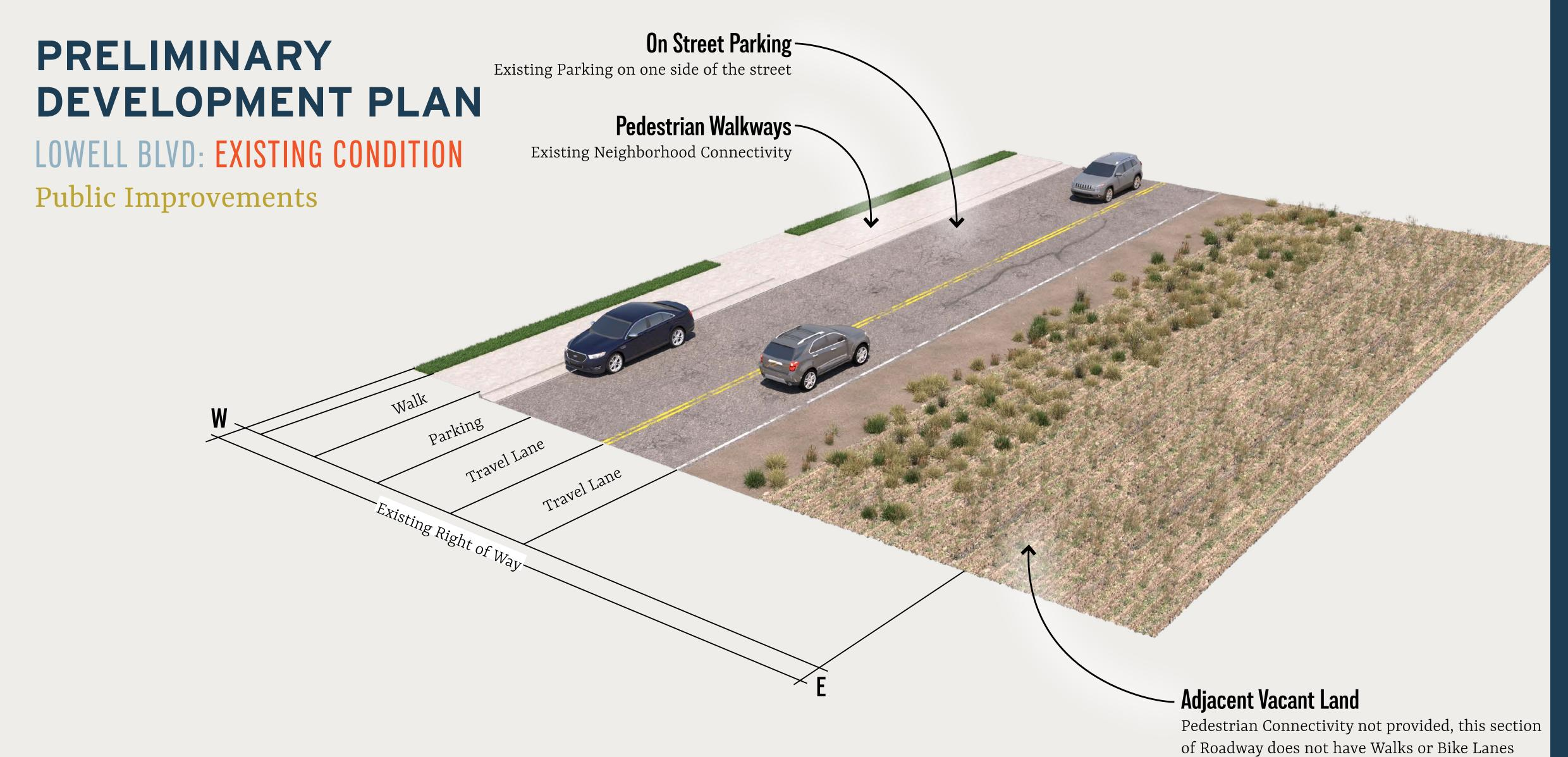
6.35 ACRES

VIEW CORRIDOR



# PHASE 1 IMPROVEMENTS FALL 2023

#### Camenisch Park **IMPROVEMENTS** Parcel E Parcel A Parcel C PHASE 1 Waterworld Complex » Sanitary Sewer 88th Ave Flynn Elementary School haw Heights Iiddle School » Water Storm Drainage Hyland Hills **Street Improvements** Sports Complex (Safety Improvements, Parking, Bike Lanes, Walks) 86th Ave Crown Point Academy Shaw Blvd Summit Square Parcel D Parcel B 84th Ave Westminster Castle Cobblestone Park 82nd Ave 36



### **Lowell Street Ex. Condition**

(84th Ave. to 88th Ave.)

1. LOWELL BLVD 2. 88TH AVE 3. FEDERAL AVE 4. 84TH AVE

#### **Native Plants and Pollinators**-PRELIMINARY Promote complex, native ecosystems and reduced water use **DEVELOPMENT PLAN On Street Parking** Parking on both sides of the street LOWELL BLVD: WITH IMPROVEMENTS On Street Bike Lanes -Dedicated Bike Lanes Public Improvements Adds to east and west sides adjacent to **Uplands:** On-street parking (east side) Ex. Walk 4-5' 5' bike lanes w 6' Parking 5' Bike Lane 10.5' Travel Lane 6' planted tree 10.5' Travel Lane lawn (east side) 5' Bike Lane 77' R.O.W. 6' Parking 6 Tree Lawn **Tree Lined Streets** 10' sidewalk (east side) 10, Malk Improved Tree Canopy 8' sidewalk (west side) **Proposed Perimeter Landscape** 18' minimum perimeter setback to primary buildings

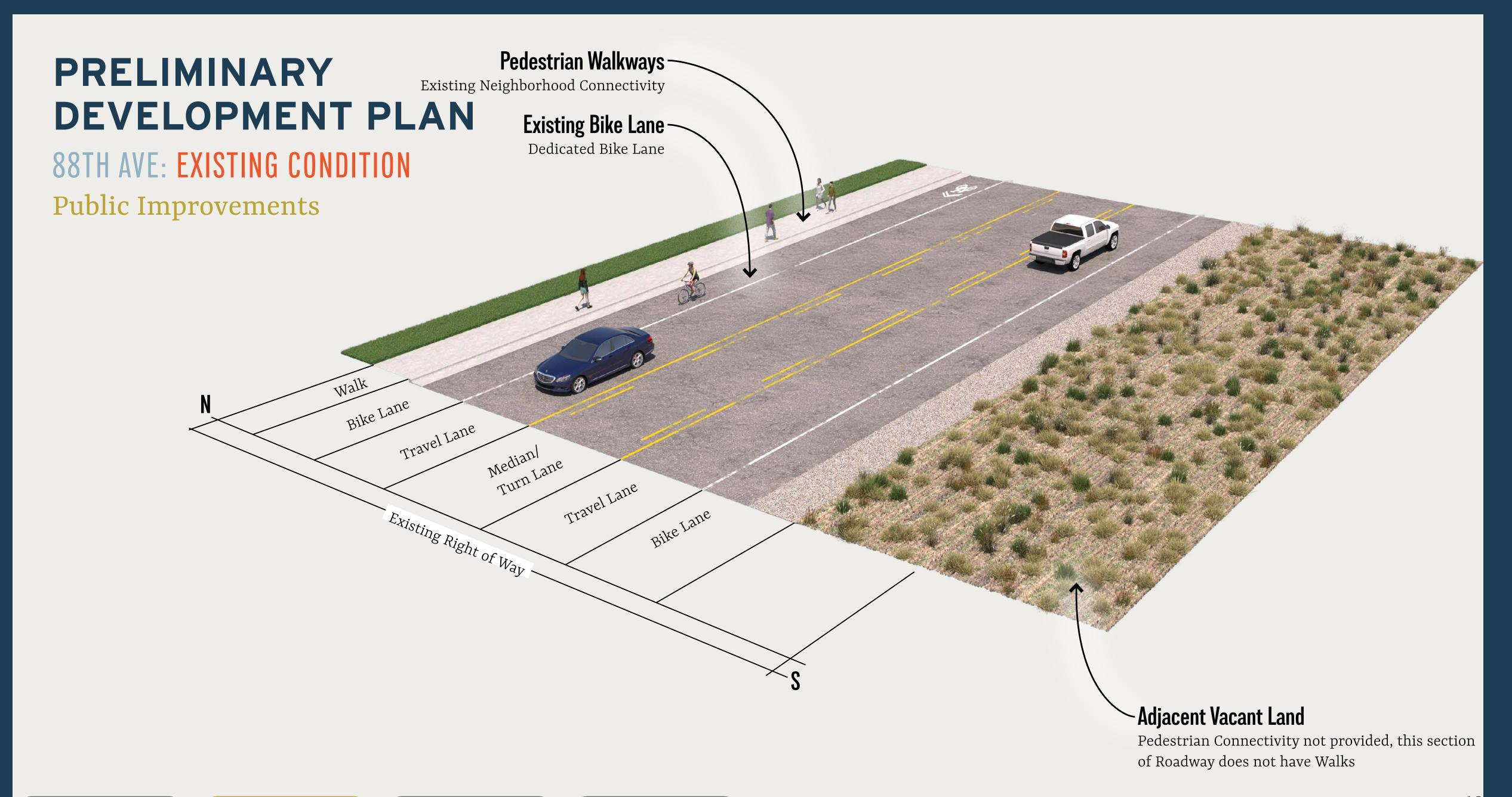
(84th Ave. To 88th Ave.) 77' Right of Way

\*Landscape will be installed w/ adjacent development parcel 17

Improved Neighborhood Connectivity

**Pedestrian Walkways** 

**Lowell Street Improvements** 



1. LOWELL BLVD 2. 88TH AVE 3. FEDERAL AVE 4. 84TH AVE

# PRELIMINARY **DEVELOPMENT PLAN** 88TH AVE: WITH IMPROVEMENTS **Public Improvements**

Adds to east and west sides adjacent to **Uplands:** 

- On-street parking (east side)
- 5' bike lanes
- 6' planted tree lawn (east side)
- 10' sidewalk (east side)
- 8' sidewalk (west side)

# **Native Plants and Pollinators -**Promote complex, native ecosystems and reduced water use 10.5'Medianl Turn Lane 10.5' Travel Lane 5.5' Bike Lane Right of Way Varies — Parking Lane 6 Tree Lawn 10, Malk

88th Avenue Improvements

5.5' Bike Lane

10.5' Travel Lane

(Lowell Blvd. to Federal Blvd.) Right of Way Varies

\*Landscape will be installed w/ adjacent develpment parcel

Improved Neighborhood Connectivity

**Pedestrian Walkways** 

buildings

**On Street Parking** 

-Tree Lined Streets

Improved Tree Canopy

**Proposed Perimeter Landscape** 

18' minimum perimeter setback to primary

Parking on one side of the street

1. LOWELL BLVD 4. 84TH AVE 2. 88TH AVE 3. FEDERAL AVE

Adjacent Vacant Land — FEDERAL: EXISTING CONDITION Pedestrian Connectivity not provided, this section of Pondayay does not have Walks on Piles Lance. of Roadway does not have Walks or Bike Lanes Public Improvements shoulder Travel Lane TravelLane Existing Right of Way-Median. 20 3. FEDERAL AVE 1. LOWELL BLVD 2. 88TH AVE 4. 84TH AVE

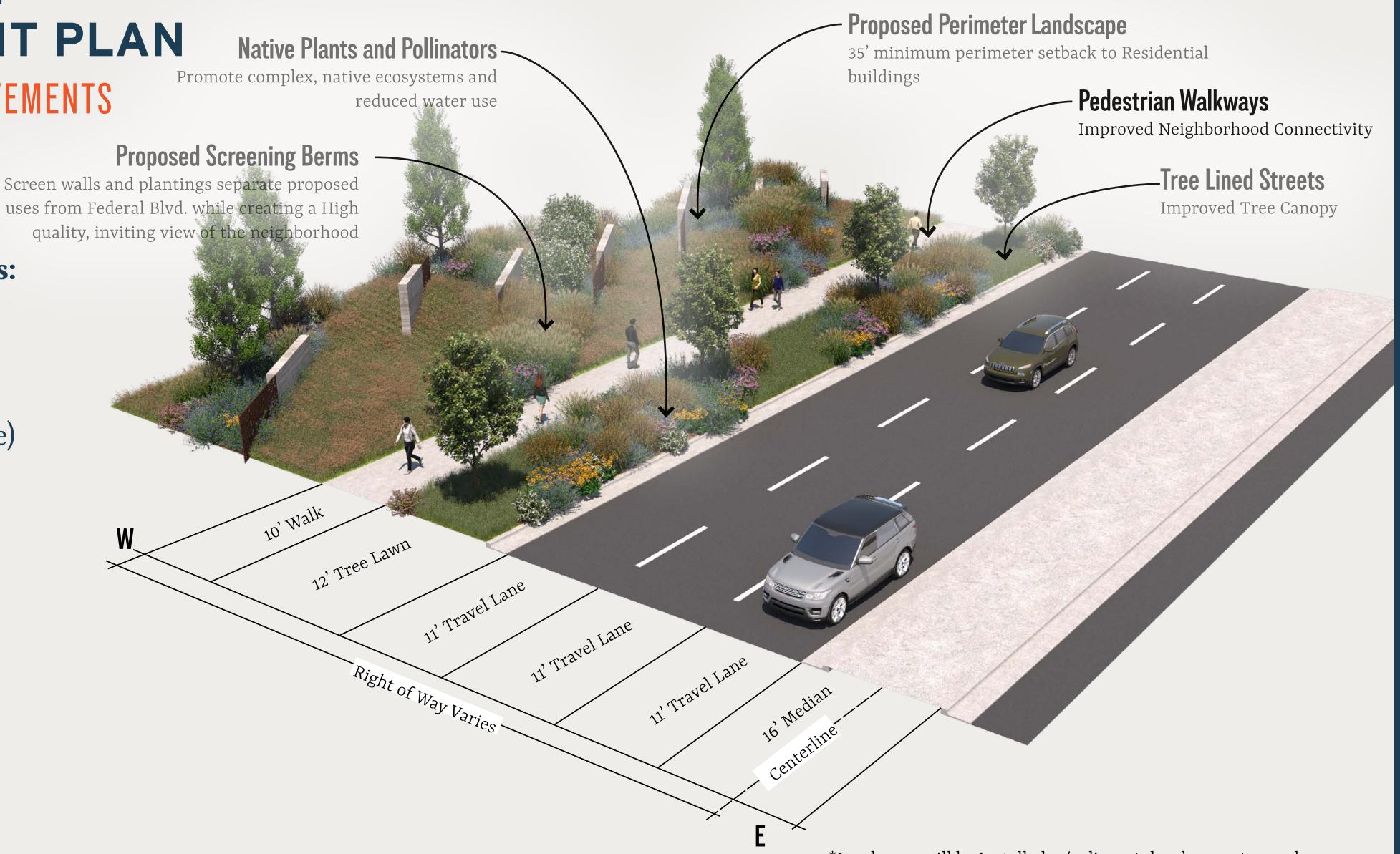
FEDERAL: WITH IMPROVEMENTS

Public Improvements

Adds to east and west sides adjacent to Uplands:

- Travel/turn lanes
- 12' planted tree lawn
- 10' sidewalk (west side)
- 8' sidewalk (east side)

1. LOWELL BLVD



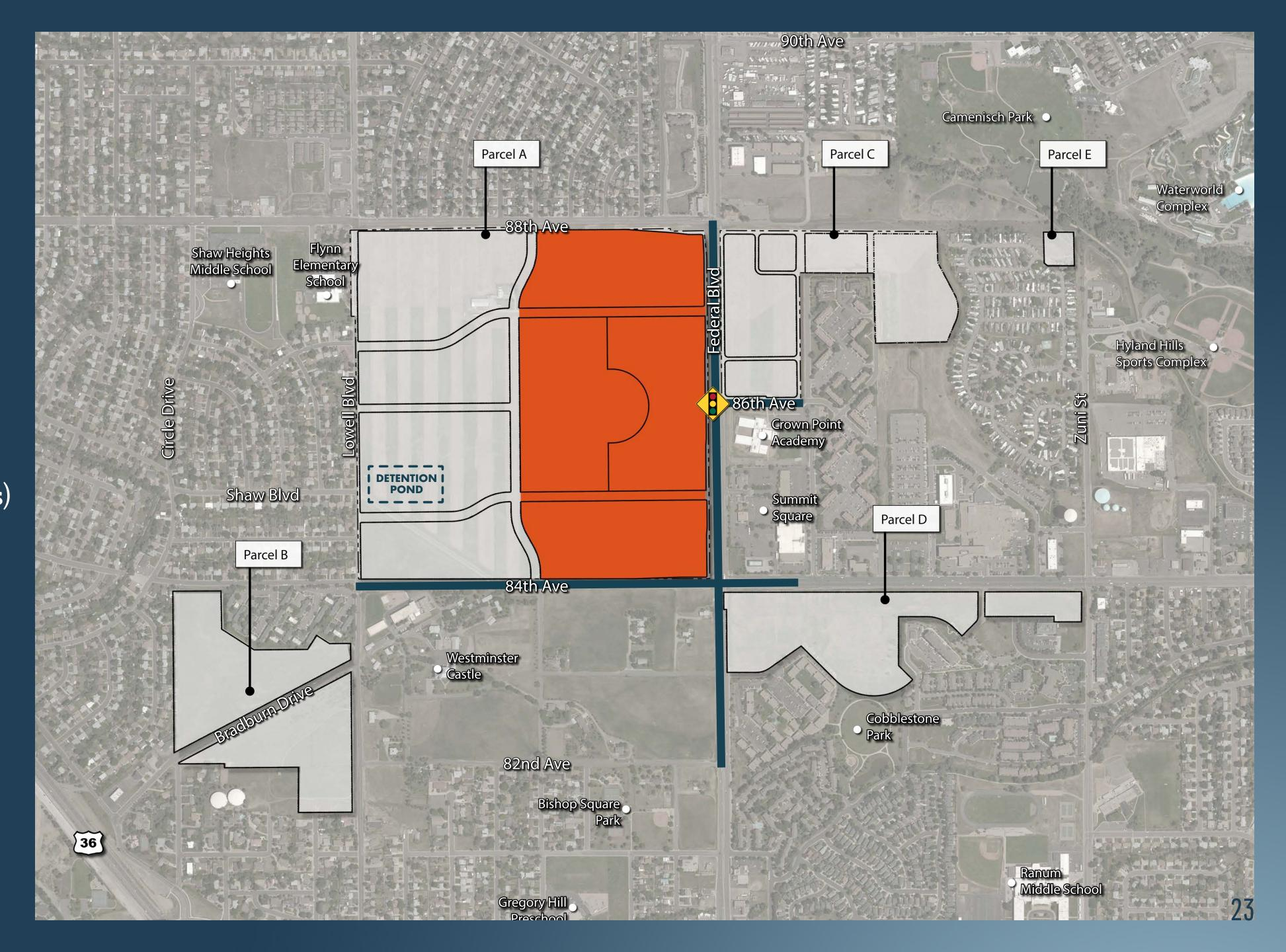
\*Landscape will be installed w/ adjacent development parcel

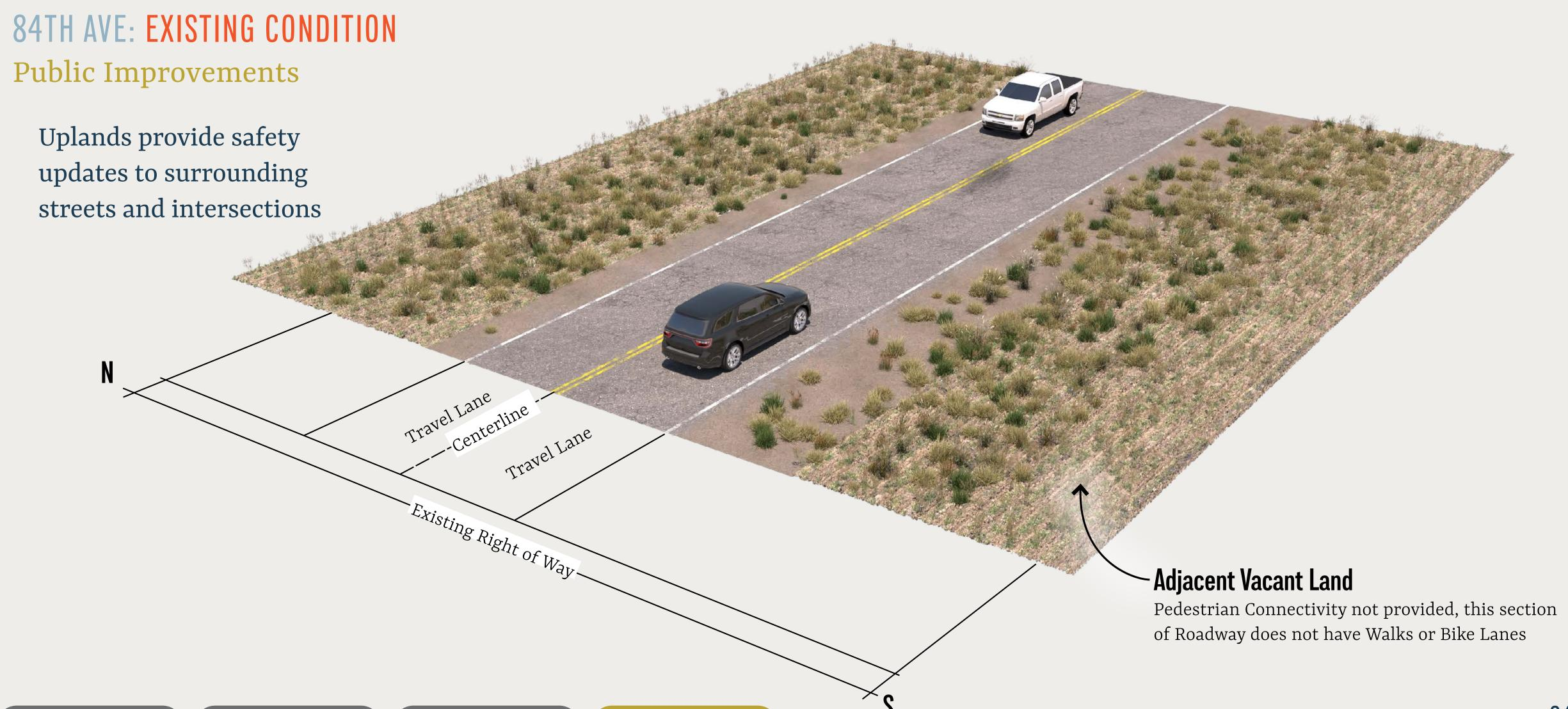
# PHASE 2 IMPROVEMENTS

### PHASE 2

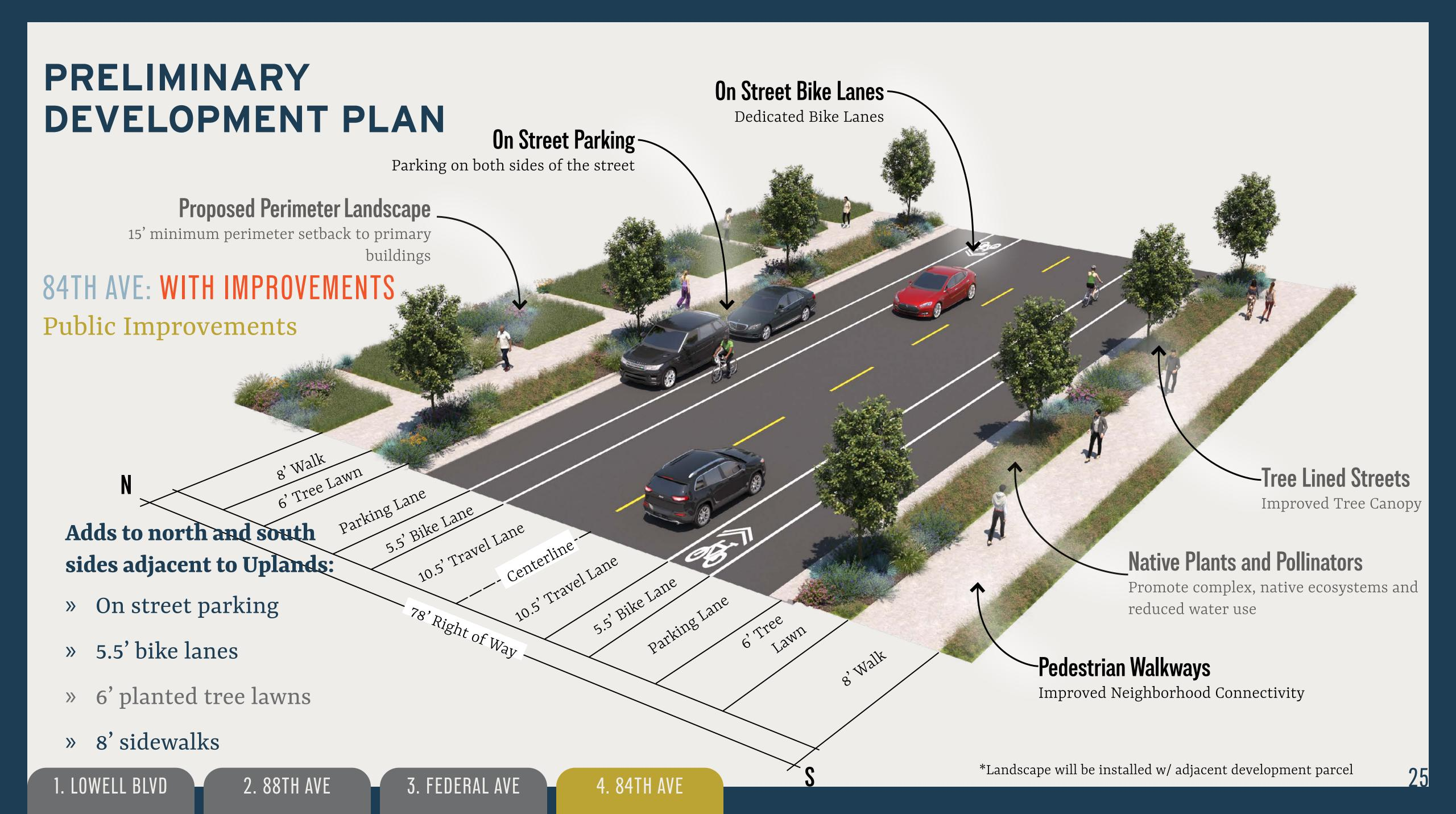
#### Improvements

- > Sanitary sewer
- > Water
- > Storm drainage
- Street improvements
   (safety improvements,
   parking, bike lanes, walks)





1. LOWELL BLVD 2. 88TH AVE 3. FEDERAL AVE 4. 84TH AVE




#### TIMING



#### AUGUST 2023

Demolition of dilapidated farm structures near 88th Ave. & Irving St.



#### SEPTEMBER 2023

Commencement of Grading operations of Parcel A. Erosion control measures will be initially installed with earthwork equipment being brought to site, then the start of the grading which will include subsurface earthwork treatment of the material for future home and roadway construction. After areas have been graded they will either be seeded or utility and roadway construction will be put in place.



#### FALL 2023

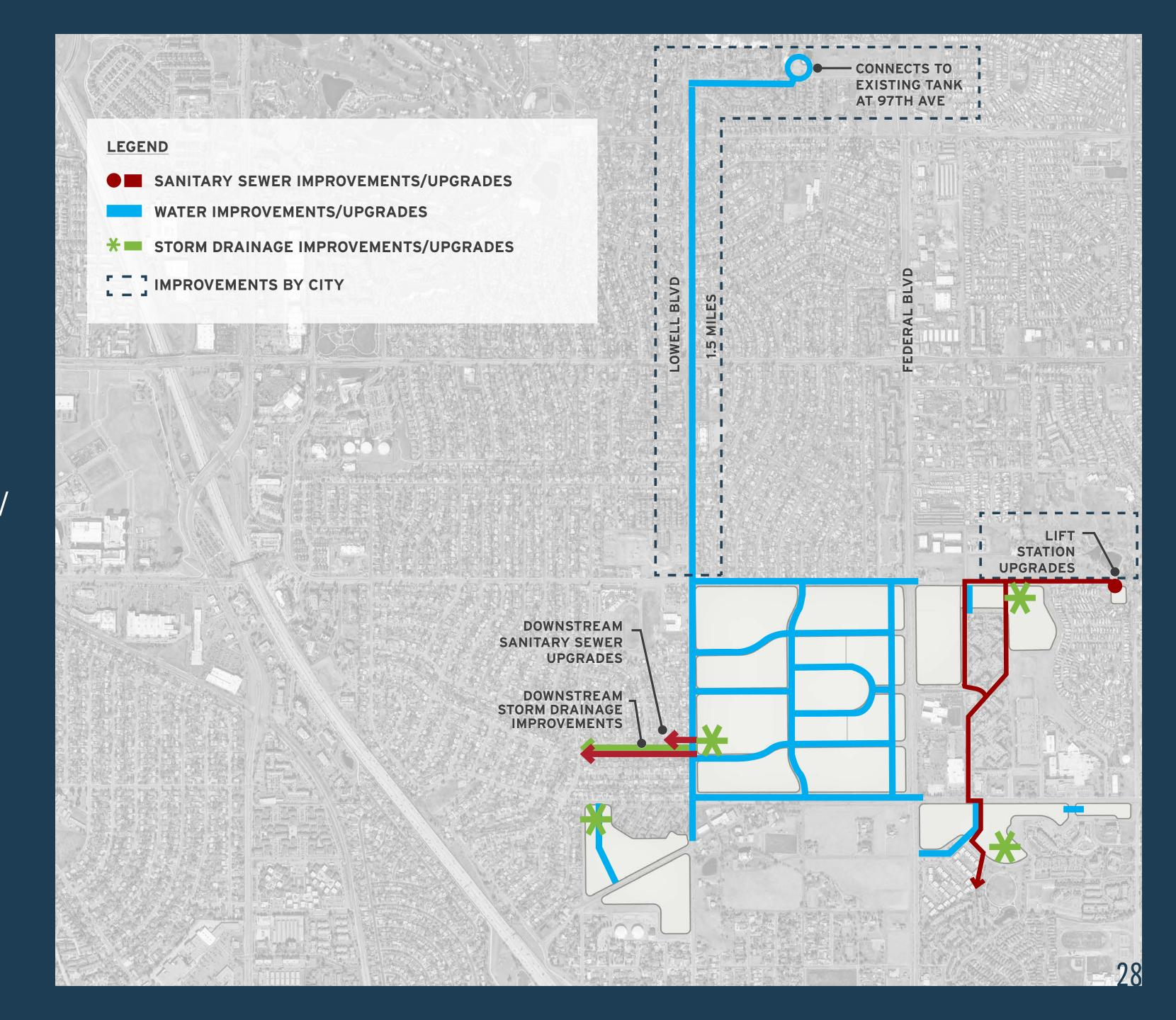
Roadway construction
will commence with
88th Avenue and Lowell
Boulevard projected to
be the initial projects.
84th Avenue and Federal
Boulevard will follow as
contractor sequencing is
coordinated.

# SUMMARY

Public Improvements

Uplands provides \$40 million in infrastructure improvements (sewer, water, storm drainage, roads, etc), including:

- Fixes downstream deficiencies, upgrades/ improves emergency conditions at existing lift station and provides new connections for the community
- > Upsizes, strengthens and supplements water lines and fire needs
- Establishes and significantly reduces downstream stormwater detention and adds water quality to all parcels



# PDP COMMITMENTS:

Storm Drainage

> Shaw Boulevard and Circle Drive

THIS IS COMPLETED WITH PHASE 1 IMPROVEMENTS



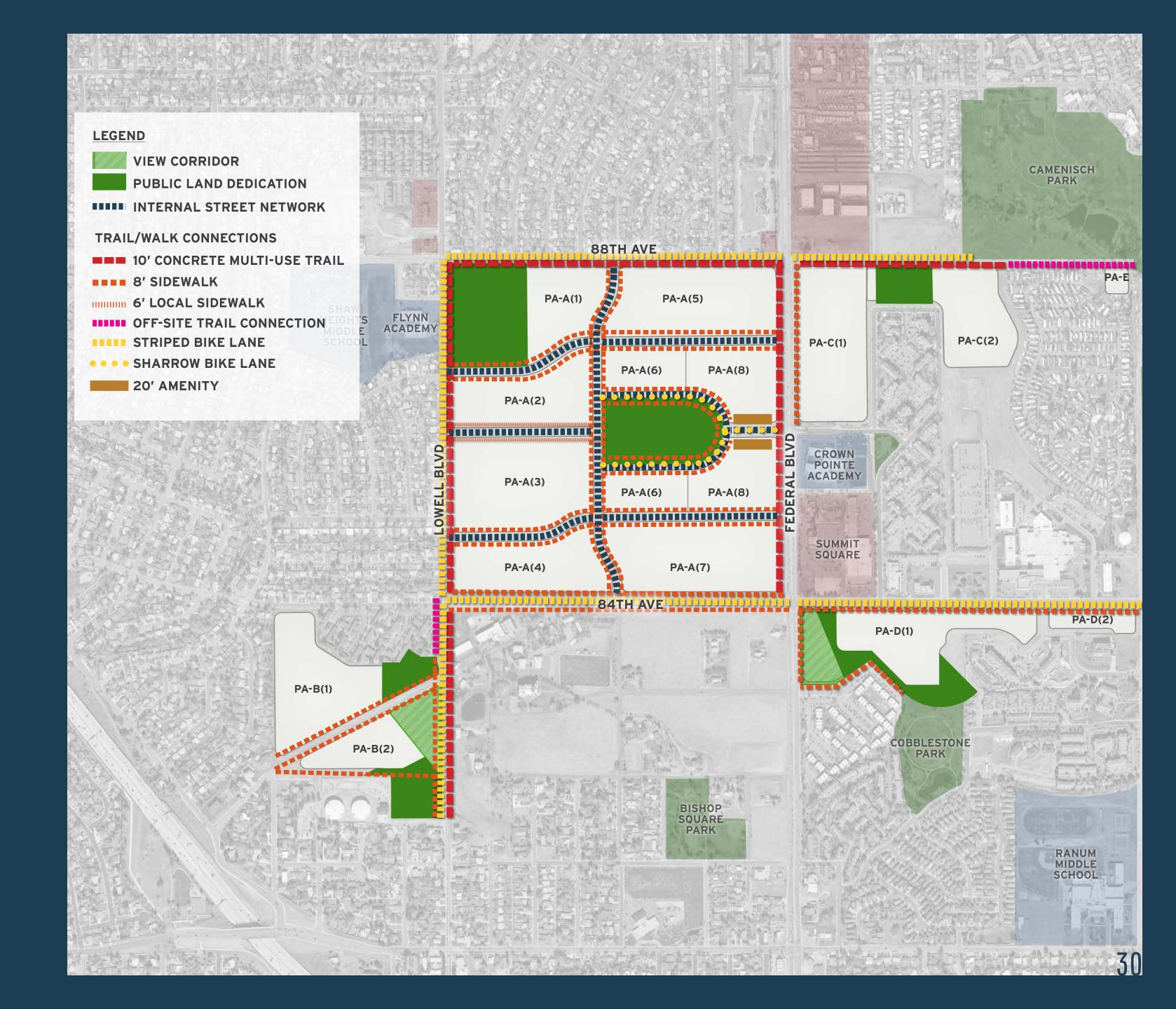
### PDP COMMITMENTS:

Bike and Pedestrian Connectivity

Uplands provides connections for existing and future residents to:

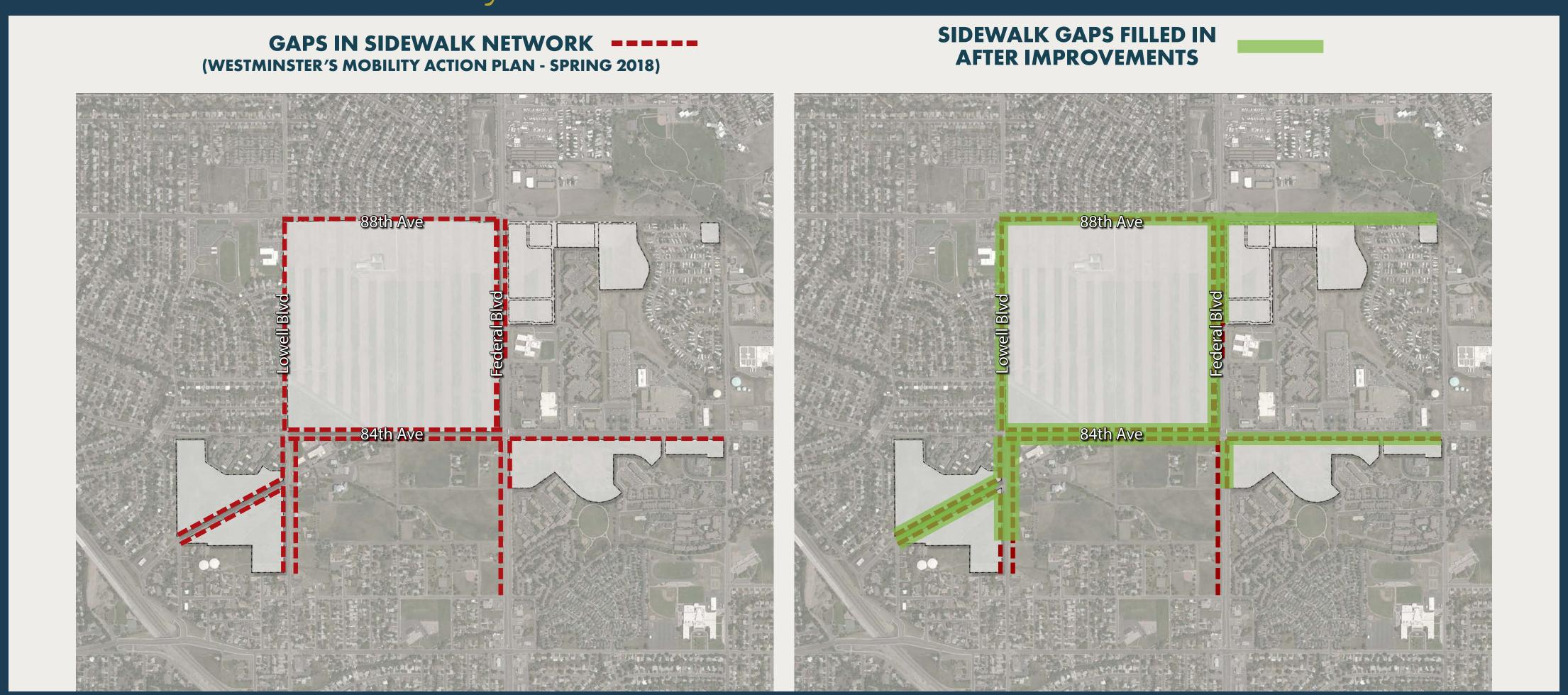
- > Existing schools
- > Existing bus stops
- Existing and proposed park and recreational amenities
- Existing and proposed businesses and services

THIS IS COMPLETED WITH PHASE 1/2 IMPROVEMENTS



### PDP COMMITMENTS:

Bike and Pedestrian Connectivity



### UPLANDS UPDATE

Public Land Dedication

11.00 ACRES

PARCEL A: NW

10.00 ACRES

PARCEL A: CENTRAL

6.06 ACRES

PARCEL B

3.00 ACRES

PARCEL C

4.24
ACRES

PARCEL D

34.30

TOTAL PUBLIC LAND DEDICATION

6.35 ACRES

VIEW CORRIDOR

THIS IS COMPLETED WITH PHASE 1/2 IMPROVEMENTS

